Fire Plan for

Manawatū-Whanganui

2024-2027





Document Title: Fire Plan for Manawatū-Whanganui 2024-2027

Published:

Document review date: [published date + 3 years]

Status of this document

This document is issued by Fire and Emergency New Zealand.

Recommendations for change

The document, its content and specific processes are not to be altered except through Fire and Emergency New Zealand document management processes.

Requests or recommendations for changes to this material should be sent to the Region Manager, Te Upoko.

© 1 July 2021 Fire and Emergency New Zealand

Contents

Introduction	1
How to use this document	1
Why do we have fire plans?	1
Content of the fire plans	1
Describe local fire risk conditions	1
Set out policy	1
Set out procedures	2
Take Fire and Emergency's other requirements, agreements and policies into account	2
Cover the entire area	2
Set out Fire and Emergency's fire control powers	2
Local area and zones	2
Local area	2
Zones	3
Consultation	3
Publish a notice	3
Consider submissions	3
Include a list of key stakeholders	3
Review and amendment	3
4 Rs of emergency management	4
Reduction	
Readiness	
Response	
Recovery	
Our commitment to working with Māori as tangata whenua	
National Framework for Fire Control	
Our policies	
Fire risk conditions	8
Fire seasons	9
Open fire seasons	10
Restricted fire seasons	10
Prohibited fire seasons	10
Trigger thresholds for changing fire seasons	11
Prohibiting fires in open air (section 52)	12
Trigger thresholds for prohibiting fire in open air	
Restricting and prohibiting activities (section 52)	12
Trigger thresholds for restricting or prohibiting activities under section 52	
Activities and risk mitigation	
Forestry operations	
Powerline auto-reclosers	
Hot works	
Retail fireworks and pyrotechnics	
• •	
Communicating changes in fire seasons and restrictions or prohibitions	15

Fire permits	16
Council by-laws, regional plans, legal covenants, or restrictions	16
When a permit is needed	16
Fire types	16
Authorised fire types, descriptions and conditions in a restricted fire season	17
Authorised fire types on public conservation land in a restricted fire season	20
Authorised fire types, descriptions and conditions in a prohibited fire season	
Authorised fire types on public conservation land in a prohibited fire season	24
Permits in prohibited fire seasons or during prohibitions under section 52	24
Applying for a permit	24
Assessment	24
Mandatory conditions	25
Fire hazard removal	26
Reporting fire hazards	26
Assessment of fire hazards	
Initial review	
Risk assessment matrix	27
Outcomes from the fire hazard assessment	28
Powers of entry	
Fire hazard removal notice (section 65)	
Imminent danger notice (section 68)	
Firebreaks	
Regulatory compliance	
Fire and Emergency's role	
Contact Fire and Emergency	
General enquiries and questions	
Lodge a complaint	
Fire hazards	
Local contacts for this plan	
·	
Glossary	32
Manawatū-Whanganui information	34
Manawatū Whanganui land cover map	35
Area overview	36
Schedule of stakeholders	38
National-level stakeholders	38
Area-level and zone-level stakeholders	40
Zone information	47
Ruapehu	47
Thresholds	50
Ruapehu zone map with defence zone	52
Whanganui	
Thresholds	56
Whanganui zone map	58
Rangitikei	59
Thresholds	62

Rangitikei zone map	64
Manawatū and Palmerston North	65
Thresholds	68
Manawatū and Palmerston North zone map	70
Horowhenua	71
Thresholds	
Horowhenua zone map	75
Manawatū/Whanganui Coastal	
Thresholds	78
Manawatū/Whanganui Coastal zone map	80
Public conservation land	81
Thresholds	
Manawatū-Whanganui Public Conservation Land map	83
Defence Zone (Waiouru, Ōhakea, Linton, Raumai Training Area)	84
Thresholds	84
Defence zone map	85

Document drafting information

Owner	Region Manager, Te Upoko
Steward	District Manager, Manawatū-Whanganui
Last reviewed	30/09/2023
Review period	Every second year

Record of amendments

Version	Date	Author	Brief description of amendment
V0.1	[Month Year]	[Name]	[enter description of update]
V0.2			

Approval

	Signature
Date:	
Title: Region Manager	
Full Name: Bruce Stubbs	

Add another block of other signatures as required

Introduction

How to use this document

The front sections of this document cover:

- general information about fire plans
- the basics of Fire and Emergency New Zealand's fire control powers
- how we use these powers to reduce the risk of unwanted fires, particularly in the open air.

The back section, <<u>Local area> information</u>, is for specific local information about this fire plan area. Fire plans must take the local fire risk conditions into account and not just apply a blanket standard across the country. All of our areas have different levels of risk, so what may be appropriate for one area of the country may not apply somewhere else.

Why do we have fire plans?

Fire plans are required by <u>section 22</u> of the <u>Fire and Emergency New Zealand Act 2017</u> (the Act) and the Fire and Emergency New Zealand (Fire Plans) Regulations 2018.

According to Regulation 5 of the Regulations, the purpose of a fire plan is to:

- provide transparency and predictability in relation to the use of Fire and Emergency's fire control
 powers under sections <u>52 to 58</u> and <u>62 to 68</u> of the <u>Fire and Emergency New Zealand Act 2017</u> in each
 local area; and
- ensure that the particular fire risk conditions in each local area are considered by Fire and Emergency
 when it establishes policies and procedures for, and exercises fire control powers within, that local
 area.

This means that we need to explain how we:

- set locally appropriate triggers for changing fire seasons for outdoor fires to:
- require permits
 - o prohibit fires
 - restrict activities that may cause unwanted fires
 - o apply our other powers to manage fire hazards or require firebreaks.

These explanations help people to understand what to expect, how to plan for this and what they need to do to comply with any requirements.

Content of the fire plans

Fire plans must do the following.

Describe local fire risk conditions

A fire plan must describe the particular fire risk conditions that exist or are likely to exist in the local area. This means that each fire plan:

- is accurate and relevant for its area
- can be broken down into specific zones within the area where fire risk conditions or control measures differ.

Set out policy

A fire plan must set out the policy for fire control in the local area. It must specify when and why we:

- restrict or prohibit fires in the outdoors
- restrict activities that may cause unwanted fires
- manage fire hazards
- require firebreaks.

Set out procedures

A fire plan must set out fire control procedures for the local area. These include:

- details of the processes that Fire and Emergency will follow
- factors that Fire and Emergency will consider when deciding to:
- issue notices of prohibitions or restrictions for fire control under section 52 of the Act
 - declare a prohibited or restricted fire season in relation to the local area, or a part of that area, under section 56 of the Act
 - o issue notices in relation to firebreaks under section 62 of the Act
 - o issue notices to remove or destroy vegetation or other things on land under <u>section 65</u> of the Act.

This means that our communities understand how we have come to those decisions, and that we can show that they are evidence-based decisions that don't impact on recreational and economic activities unnecessarily.

Take Fire and Emergency's other requirements, agreements and policies into account

A fire plan must be consistent with:

- Fire and Emergency's national strategy
- any local planning by Fire and Emergency for the local area
- any current operational service agreement and memorandum of understanding that Fire and Emergency has with other agencies or people relevant to the local area
- any relevant Fire and Emergency policies. The first part of this template highlights policies that impact our regulatory role, However, fire plans must comply with other Fire and Emergency internal policies, such as records management.

Cover the entire area

A fire plan must cover the entire local area that it relates to, but we can break each area down into smaller zones to manage them individually. This ensures that each fire plan is relevant to everywhere within its area.

Set out Fire and Emergency's fire control powers

Fire plans are not about how we fight fires in the local area, or the resources available to do so. This plan is about how, when and why Fire and Emergency will exercise its fire control powers to reduce the incidence of unwanted fires in the area.

Local area and zones

Local area

In these fire plans, local area is the area within each Local Advisory Committee's (LAC's) boundaries.

The Fire and Emergency New Zealand (Fire Plans) Regulations 2018 indicate that Fire and Emergency must prepare and issue a fire plan for each local area as soon as possible after the boundaries of the LAC for the local area are set.

In May 2019, the Board of Fire and Emergency New Zealand approved LAC boundaries aligned with the Civil Defence Emergency Management Group (CDEMG) boundaries as originally proposed and publicly consulted. There was one modification in the Hawke's Bay LAC area to include the Tararua District.

Zones

When dividing a local area into zones, we consider factors such as climatic conditions, geographical features, land use or territorial authority.

We also look at previous analyses of the wildfire threat.

Applying fire seasons to zones

When we apply fire seasons to a zone, we consider:

- whether they season make sense from a fire science point of view
- how we can communicate to the public where the boundaries are.

Consultation

Before issuing a fire plan for a local area, or an amended fire plan, Fire and Emergency must do the following:

Publish a notice

The notice should:

- outline the proposed plan
- say where you can see and read a copy of the plan
- say how you can make a submission on the plan and where to send your submissions
- give the closing date and time for submissions.

It must be published in the Gazette, or in a newspaper circulating in the local area, or a website.

Consider submissions

Fire and Emergency New Zealand must consider every submission received by the closing date and time for submissions.

Include a list of key stakeholders

A fire plan should include a list of key stakeholders in the local area and zone information. Stakeholders include those who:

- were involved in creating the plan
- should contribute to maintaining it and making relevant decisions.

Record stakeholder engagement

Fire and Emergency will record stakeholder engagement and their inputs in the stakeholder engagement plan for the fire plan.

Review and amendment

Fire and Emergency may amend a fire plan at any time.

However, we must review the fire plan for each local area at least once every 3 years, or if there are significant changes to the boundaries of the local area.

When we review the fire plan for a local area, we must either:

- confirm that the fire plan is still appropriate for that area
- amend the fire plan as necessary and consult on changes.

4 Rs of emergency management

The '4 Rs' sum up New Zealand's approach to emergency management – reduction, readiness, response and recovery.

Fire plans are a part of reduction space. Previous fire plans issued under the old rural fire authorities also included readiness and response. We now put that information in our other planning work and operational procedures.

The next sections outline the work Fire and Emergency does in each of the 4 Rs.



Reduction

Reduction means:

- identifying and analysing long-term risks to human life and property
- taking steps to eliminate these risks if practicable
- if not, reducing their impact and the likelihood of them occurring.

The first of Fire and Emergency's principal objectives is to reduce unwanted fires.

For Fire and Emergency, this work includes

- our National framework for fire control. This framework includes:
- these fire plans
 - o our fire control powers for reducing the likelihood of unwanted fire from the use of fire in the open air
 - o our fire control powers for reducing the likelihood of other causes of wildfire by setting fire seasons, requiring fire permits, firebreaks and fire hazard removal

- evacuation procedures and evacuation schemes for buildings
- input into building design for fire safety, and our part in the building consent application process
- the national automatic fire alarm system
- influencing policies within standard-setting bodies and with central and local government
- public education campaigns around escape planning, fire safety, and smoke alarms.

Readiness

Readiness means developing operational systems and capabilities before an emergency occurs. These include self-help initiatives for the public, specific programmes for emergency services, lifeline utilities and other services.

For Fire and Emergency, this includes:

- establishing and maintaining our response capability (our fire stations and trained people) across the country
- the 111 call centre where the public can report fires and other emergencies
- contact lists and contracts with service providers that we can use in response
- tactical plans (how we plan to respond to a particular site or location)
- community planning
- work with local government around provision of water for firefighting

Response

Response means:

- attending incidents
- taking any actions from the time our communications centres are notified until to the incident controller moves the incident to recovery phase.

For Fire and Emergency, this includes:

- firefighting
- responding to hazardous substance incidents
- rescuing trapped people
- urban search and rescue.

It can also include responding to:

- medical emergencies
- maritime incidents
- other rescues
- weather events and disasters
- incidents where substances present a risk to people, property or the environment
- any other situation where we can assist.

Note: This fire plan is not a response related plan.

Recovery

Recovery means helping people who have suffered loss and trauma to receive the appropriate support. It involves coordinated efforts and processes to bring about the immediate, medium-term and long-term recovery of a community following a major emergency.

For Fire and Emergency, this includes:

- during our immediate actions at emergencies, following good incident management practices that minimise the short-term and long-term impact and consequences of the original event
- helping those immediately affected by the emergency get the support they need, including making sure people suffering loss and trauma receive appropriate support from the relevant agency.

In addition, as a precursor to recovery, we:

- support and encourage communities to pre-plan for major events
- support recovery/clean-up activities to strengthen community resilience following an incident.

Our commitment to working with Māori as tangata whenua

Fire and Emergency recognises the status of Māori as tangata whenua and, as such, the importance of Māori communities as key stakeholders in Fire and Emergency's work.

We recognise:

- iwi and Māori as community leaders with an important role to play in preventing fires and other emergencies, building community resilience, and informing emergency response
- iwi as our partners in risk reduction as significant and growing land and forest owners
- Māori are disproportionately affected by unwanted fires, and that needs to change.

By committing to working with tangata whenua, we contribute to a safer environment not only for Māori but for all New Zealand communities.

We will do this by building strong relationships that enable us to engage with iwi and Māori as we design and deliver services. This will require us to engage in culturally appropriate ways. We will strengthen our cultural capability, diversity and inclusion, so that we better reflect and engage with the communities we serve.

National Framework for Fire Control

Not all fires are unwanted. New Zealand has a long history of using fire as a tool, for land management, cooking, recreation, comfort, and warmth.

The National Framework for Fire Control consists of policies, procedures and tools that enable Fire and Emergency to manage fires. The framework supports people to use fire safely where appropriate and restricts or prohibits its use when there is a risk of unwanted fire.

The public face of the framework is:

- the <u>Checkitsalright.nz</u> website
- the fire permit application system
- these fire plans
- additional information on our public website <u>fireandemergency.nz</u>.

Fire and Emergency can apply a number of statutory fire control powers to reduce risk:

- Setting fire seasons
- Prohibiting fire in open air or revoking the prohibition
- Prohibiting or restricting activities or revoking the prohibition or restriction
- Fire permitting
- Control of firebreaks

• Fire hazard removal

Our policies

This table sets out the current internal policies and supporting processes that guide our decisions and actions.

Policy	Detail
Fire seasons, prohibitions and restrictions policy	 Relates to sections 52 to 58 of the Act and decisions to: declare or revoke a prohibited or restricted fire season prohibit fire in open air or revoke a prohibition prohibit or restrict activities that may cause a fire to start or spread and revoke prohibition or restriction.
Fire permitting policy	Supports the policy above and defines actions for: supporting a member of the public who is applying for a fire permit assessing a fire permit application granting or renewing a fire permit refusing to grant or renew a fire permit suspending or cancelling a fire permit operational decisions when responding to an alarm of fire in open air.
Fire hazard removal policy	Relates to sections <u>65 to 68</u> of the Act and decisions about what to do when: • a potential fire hazard is reported to Fire and Emergency • we assess a potential fire hazard • we arrange for the removal or destruction of a confirmed fire hazard.
Regulatory compliance policy	Covers how we monitor and take action to identify and influence landowners and others to comply with the requirements of the Act and other relevant legislation. This covers activities which: • reduce harm from unwanted fire • support the safe use of fire as a land management tool and reduce harm if fire escapes control • minimise avoidance of the Fire Emergency levy • reduce non-compliance with any legislation or regulations under which Fire and Emergency New Zealand has a compliance function.
Firebreaks policy	Relates to sections 62 to 64 of the Act to support decisions and actions relating to requirements for landholders to: make and clear any firebreak on the landholder's land remove any vegetation or other thing from an existing firebreak.

Fire risk conditions

The Act defines the circumstances where we can use our fire control powers to prohibit fire and or restrict other activities as when:

- fire risk conditions exist or are likely to exist in the area; and
- the prohibition or restriction is necessary or desirable for fire control.

We also take these into account when setting fire seasons.

The Act defines fire risk conditions Act as weather or other conditions that will, or are likely to, endanger persons or property by increasing the risk of the outbreak or spreading of fire.

Decision-makers must be satisfied that:

- fire risk conditions, and potential ignition sources exist, or are likely to exist in the area
- these will endanger people or property by increasing the risk of outbreak or spread of fire.

They make decisions based on evidence, not for the convenience of Fire and Emergency.

This table sets out other conditions we consider to be fire risk conditions for the purposes of exercising our fire control powers.

Condition	Description
Fire weather science	The NZ Fire Danger Rating System includes measures such as: • Build-up Index (BUI) • Initial Spread Index (ISI) • Fire Weather Index (FWI) • Grass curing percentage • Fine Fuel Moisture Code (FFMC) • Drought code (DC).
Topography	 Factors that influence how a fire spreads, including: steepness of slope direction fire is facing, i.e. aspect terrain features, e.g. gullies and chimneys.
Fuel behaviour models	The characteristics of fuel, or vegetation, that contribute to fire ignition and spread.
History of fires	History of recent fires and their ignition sources in the area, based on available fire data.
Socio-economic factors	Factors that influence the likelihood of fires being lit for cooking purposes and to dispose of rubbish in backyards, e.g. absentee owners and lifestyle blocks burning during holiday season. Expectations of the public to be able to light certain types of fires, e.g. cultural cooking fires.
Time of year	Time of year, e.g. land clearing forestry, land clearing hill and high country, late winter to spring.
Public knowledge – awareness of the risks	The expected public awareness of risks may be low, e.g. a large influx of visitors during summer holiday periods who may reasonably be expected to have little understanding of the risks of lighting fires in an area.
Proximity to property or other values	The closeness of property or other valuables to fire, for example: If the values, e.g. size of land parcels in an urban area distance from commercial forestry.

Condition	Description
Ability to respond effectively	 Factors that contribute to our ability to respond to an out of control fire include: availability of response resources, i.e. people and equipment isolation accessibility issues availability of water supplies.
Impacts from natural hazards	Natural hazards impacts are likely to influence resource availability and the likelihood of fires.
People	The presence of people increases the risk of fire.
Impact of other events that increase the risk of the outbreak or spread of fire	Events that increase the risk of potential fire, e.g. the rupture of an oil pipeline.

Fire seasons

Fire seasons are used to:

- inform people about the requirements for or restrictions on lighting fires in the open air
- manage the use of fire to protect communities from the consequences of unwanted fire.

There may be other legal requirements and regulatory approvals needed for a fire under other legislation, such as the <u>Resource Management Act 1991</u>, or Council by-laws. It is your responsibility to comply with all other legislation and get all other necessary approvals.

Fire and Emergency can declare or revoke a prohibited or restricted fire season in an area. We use our fire seasons, prohibitions and restrictions policy and associated processes to manage this.

Fire seasons are applied to geographic zones based on:

- the fire environment (fuel types, fuel condition (curing/dryness), weather, topography, historic trends)
- fire climatic zones
- topographical boundaries/features (rivers, roads, coastlines, forest and national park boundaries)
- fire control considerations.

There are three types of fire season is in force at any time in an area or zone:

Open fire season



Open fire seasons are for periods when conditions enable people to safely use fire and manage the risks themselves. There is still a requirement to not cause or allow a fire to get out of control or leave a fire smouldering in a way that increases the likelihood of harm or damage arising from the start or spread of fire.

Restricted fire season



Lighting a fire is riskier than usual and you must get a fire permit. This permit may also have specific conditions to make sure you can light a fire safely and it will remain under control.

Prohibited fire season



Lighting fires in the open air is not permitted. Existing fire permits are suspended, though fire permits may still be granted in exceptional circumstances.

It is important that stakeholders know what the current fire season is and understand how they can comply with the requirements.

To see what the current fire season is within a local area (or zone within an area) go to checkitsalright.nz.

Open fire seasons

We use an open fire season when the fire danger is consistently low enough that Fire and Emergency does not need to apply additional controls on when people can light fires in the open air. To help you to use fire safely, we have a set of guidelines for fire types that you should follow even when there are no restrictions or prohibitions in place, see the <u>Authorised fire types</u>, <u>descriptions and conditions</u> table below for guidance.Note that this does not mean that you can light fires anywhere you want to. You should still check the conditions at <u>checkitsalright.nz</u> and follow any advice provided.

Those lighting a fire have a duty of care to ensure that fire remains under control and is fully extinguished once complete. Section 60 (1) of the Act requires this: 'A person must not cause or allow a fire to get out of control and to spread to vegetation or property.'

Other legislation or regulatory requirements, such as local council or regional council by-laws or air quality plans, may apply additional restrictions, or not allow you to light a fire at all.

You must also have permission from the landowner or occupier to light a fire, even in an open fire season.

We still like to hear from you if you are lighting a large fire, e.g. for land management, so that we can share advice on how and when to light and use your fire safely. Go to our <u>Fire Permit website</u>. Select Lighting a fire in an open season and complete the address info or use the map. Once the address information updates and confirms an Open fire season, select the Notify Us of your fire button at the bottom of the screen and complete the form.

This also helps us manage notifications about your fire that might be made by members of the public.

Restricted fire seasons

We use restricted fire seasons when the fire danger has increased enough that we need more control over where, when and how people use fire.

Requiring permits for particular types of fires in the open air lets us know where and when fire is being used. This means our fire brigades don't need to respond unnecessarily.

It also gives us an opportunity to advise how to light and use the fire safely. We can also apply conditions about when the fire can be lit, how big it can be, or any other requirements that reduce the chance of the fire escaping control. Go to firepermit.nz to check and apply

Note: When you get a permit, you must read and follow the conditions of that permit.

Prohibited fire seasons

When the fire danger reaches higher levels, we need to stop people from lighting fires that may escape. Fire behaviour during these conditions makes fires very difficult and dangerous to contain, control and extinguish.

Certain types of fires may still be used, but people need to be very careful with fire during these times. See the section on Authorised fire types in a prohibited fire season.

Trigger thresholds for changing fire seasons

The New Zealand Fire Danger Rating System and its component Fire Weather System are a consistent, scientific way to monitor the fire danger in an area.

Trigger thresholds are based on relevant fire weather measurements and values. They are set in consultation with stakeholders for declaring restricted and prohibited fire seasons within the fire plan area or fire season zone within that area. The trigger thresholds identify when prevailing weather conditions create ongoing potential for problem fires.

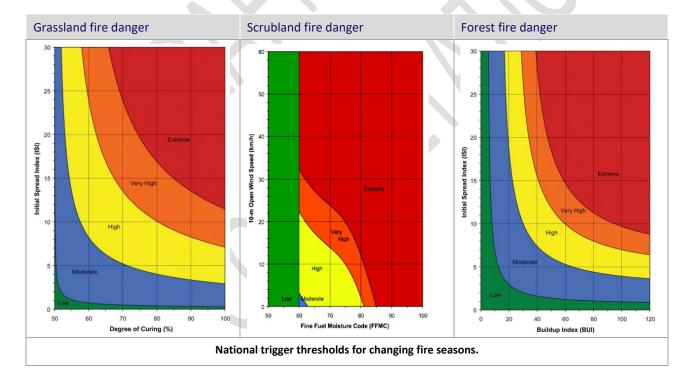
The trigger thresholds use:

- the Remote Automatic Weather Station (RAWS) climatology data for the fire plan area or zone.
- historical fire data for the fire plan area or zone.

Other factors, such as resource availability or other emergency events, may also influence a decision to declare or revoke a fire season earlier or later than the trigger threshold would indicate.

Forecast weather trends must be taken into consideration when declaring a change in fire season. An upcoming rain event may defer a change in fire season or forecast dry weather. Strong winds may indicate a need to change fire season days before the trigger threshold would otherwise be reached.

Locally agreed thresholds will be listed in the zone information in this document.



Prohibiting fires in open air (section 52)

Fire and Emergency may sometimes need to prohibit fires in the open air outside the usual fire season changes. We only use this control very rarely, in exceptional circumstances – for example:

- during large or multiple incidents that put firefighting resources under strain
- when extreme fire weather conditions occur during a restricted fire season, e.g. strong dry winds, high temperatures associated with very low humidity
- when emergency events occur, e.g. a rupture of the Marsden Point fuel pipeline, increasing the fire hazard in a specific area.

We can only prohibit fires in the open air when fire risk conditions exist or are likely to exist that indicate that the prohibition or restriction is necessary or desirable for fire control.

Fire and Emergency may also prohibit fires in the open air while any pandemic support legislation, such as the <u>Epidemic Preparedness (COVID-19) Notice 2020</u>, is in force. Fire and Emergency can do this without needing to consider fire risk conditions or other factors. This might happen if our response capabilities are affected by any pandemic, and we aren't able to respond effectively if there is an unwanted fire.

Fire and Emergency can create temporary zones that are smaller than the zones in this fire plan for the purposes of limiting the impact of prohibiting fires in open air under <u>section 52</u> of the Fire and Emergency New Zealand Act 2017.

If someone breaches the ban, they can be charged under section 54 of the Act.

Trigger thresholds for prohibiting fire in open air

We can use the same Fire Weather System trigger thresholds for prohibiting fires in the open air under section 52 as we do for changing to a prohibited fire season, but use section 52 when the fire risk conditions are not expected to last long enough to make changing to a prohibited fire season practical.

If Fire and Emergency has come to an agreement with stakeholders on other thresholds for when to implement a <u>section 52</u> prohibition of fire in open, these will be included in the zone information in this document.

Restricting and prohibiting activities (section 52)

Sometimes fire risk conditions are so high that certain activities may cause a fire to start or spread. These activities include:

- roadside mowing
- 'hot works' cutting or welding operations outdoors using portable gas, disc grinder or arc welding equipment that produces sparks, flames or heat
- chainsaw use or scrub-cutting
- mowing, ploughing or harrowing fields
- use of retail fireworks and, in certain conditions, pyrotechnics (See the <u>Retail fireworks</u> and <u>Pyrotechnics</u> sections below)

<u>Section 52</u> of the Act allows us to prohibit or restrict one or more activities in an area or areas when we assess that:

- the activity (including access to an area) may cause a fire to start or spread and adequate controls are not available
- fire risk conditions exist or are likely to exist in the area
- the prohibition or restriction is necessary or desirable for fire control purposes
- it's not possible to adequately mitigate the assessed risk.

This table defines prohibition and restriction.

When an activity is	It means the activity
Prohibited	must not be undertaken at all by any person while the prohibition is in effect (except if it is an excluded activity that relates to the carrying out of essential services in the area).
Restricted	 can be undertaken subject to certain conditions, such as restrictions on: the times of the day the manner in which it is undertaken.

If we have restricted or prohibited access to a location under <u>section 52</u>, we can't prevent someone who lives or works in the location from entering. <u>Section 52</u> also doesn't prevent someone from carrying out essential services where it applies.

Essential services are:

- supplying and distributing of food, water, fuel, power, and other necessities
- maintaining transport and communication facilities that are essential to the well-being of the community
- maintaining the health of the community
- maintaining law and order, public safety, and the defence of New Zealand
- preserving property at immediate risk of destruction or damage.

Fire and Emergency can create temporary zones that are smaller than the zones in this fire plan for the purposes of limiting the impact of restricting or prohibiting activities under section 52.

If someone fails to comply with the restriction or prohibition, they can be charged under <u>section 54</u> of the Fire and Emergency New Zealand Act 2017.

If we've agreed with stakeholders on set thresholds for implementing a section 52 restriction or prohibition, we'll include these in the zone information in this document.

Trigger thresholds for restricting or prohibiting activities under section 52

Some industries have their own restrictions that they place on themselves when fire risk increases. However, we will use <u>section 52</u> to apply the restrictions or prohibitions to everyone within the zone when either:

- these voluntary restrictions are not enough to reduce the risk of a fire starting or spreading, or
- we need to restrict or prohibit the public from the same high risk activities.

Our policy for fire seasons, prohibitions and restrictions says that we only prohibit or restrict activities if:

- we have engaged with stakeholders
- they are unable to satisfactorily mitigate the identified risks.

Legally restricting or prohibiting activities can have a significant economic impact, so we won't do it without due consideration.

If we've agreed with stakeholders on set thresholds for implementing a <u>section 52</u> restriction or prohibition, we'll include these in the zone information in this document.

Activities and risk mitigation

Forestry operations

The NZ Forest Owners Association's <u>Forest fire risk management guidelines</u> (2018) have trigger point tables and fire prevention actions at different fire danger levels. Fire and Emergency supports these guidelines.

If local trigger values have been set, they will be listed in the zone information in this document. NIWA's fire weather website www.fireweather.niwa.co.nz will be updated to display the levels decided locally.

Powerline auto-reclosers

Most power companies use a computer-controlled auto recloser system. This attempts to reconnect the power up to three times after a fault, before they send a technician. If a downed wire caused the fault, this creates three potential sparking events.

If local trigger values have been set, they will be listed in the zone information in this document. NIWA's fire weather website www.fireweather.niwa.co.nz will be updated to display the levels decided locally.

To comply with the <u>Electricity (Hazards from Trees) Regulations 2003</u>, power companies also take other risk reduction measures. These include trimming trees around power lines, reporting faults to the public, putting power lines underground, and giving guidance on tree planting.

Hot works

This includes activities such as welding, grinding, and metal cutting.

If local trigger values have been set, they will be listed in the zone information in this document. NIWA's fire weather website www.fireweather.niwa.co.nz will be updated to display the levels decided locally.

Fire and Emergency will work with Waka Kotahi (NZTA) and local councils on roadside mowing issues during days with elevated fire danger and changing operations to suit conditions.

We will also work with Federated Farmers through the Land Management Forums to discuss the approach to fire measures, using machinery and equipment during high fire danger periods and the potential effect on local landholders.

Retail fireworks and pyrotechnics

Fire and Emergency does not regulate the use of fireworks or pyrotechnics when fire risk conditions are not elevated.

The term 'firework' is reserved for retail fireworks that are specifically sold to the public. A display of 'fireworks' does not require written agreement from Fire and Emergency. However, pyrotechnics are classed as a hazardous substance and must be under the control of a person who holds a certified handler compliance certificate for the substances they are working with. This person must get written approval from Fire and Emergency before they hold a display.

When fire risk conditions are elevated, Fire and Emergency can restrict or prohibit the use of fireworks, and in certain circumstances, pyrotechnics, as an activity under <u>section 52</u> of the Fire and Emergency New Zealand Act 2017.

Fireworks

Sale of fireworks is regulated by the <u>Hazardous Substances (Fireworks) Regulations 2001</u>. Storage is regulated by the <u>Health and Safety at Work (Hazardous Substances) Regulations 2017.</u>

Council by-laws may limit where and when fireworks may be used.

Whether fireworks should be banned is a decision for Government, and our work related to fireworks will continue to reflect decisions made by central Government.

Fire and Emergency is responsible for promoting fire safety, so we advise the public on using fireworks safely. We recommend people attend publicly organised displays where possible.

Pyrotechnics

Applications for indoor and outdoor pyrotechnic displays need to comply with sections 9.35 and 9.43 of the Health and Safety at Works (Hazardous Substances) Regulations 2017.

The person in charge of a pyrotechnics display must get written agreement from Fire and Emergency before holding the display.

The exception to requiring written agreement is for a class 1 category G pyrotechnic display. This is where the pyrotechnics are used for special effects (e.g. film set) and there is no intention to display them to the public.

Fire and Emergency is not an enforcement agency for hazardous substances.

Fire and Emergency's agreement or otherwise to a specific pyrotechnic display proceeding will be determined in accordance with Fire and Emergency's policy and standard operating procedures relating to the same.

Sometimes, after we consider the relevant risk conditions in a particular area, we may decide that, even where the requirements of the Health and Safety at Work (Hazardous Substances) Regulations 2017 could be met in terms of controlling fires igniting within an exclusion zone, the risk to the surrounding area outside of any exclusion zone nevertheless requires a prohibition or restriction of pyrotechnic displays generally under section 52. However we are only likely to do this in situations where, for example, the terrain, weather and substrate are such that there is a risk of a pyrotechnic display causing fire to ignite outside of any exclusion zone in the area.

Communicating changes in fire seasons and restrictions or prohibitions

It's important that people planning to light fires in the open air know whether they can do so safely and legally. This means they need to know:

- the current fire season in the area
- whether any other prohibition applies
- whether a permit is required.

We notify our communities, stakeholders and partners of fire season changes and restrictions and prohibitions under <u>section 52</u> of the Act in several ways. These include:

- · direct contact with our partners and stakeholders, including email
- local newspaper and radio ads
- social media and media
- email and text directly to permit holders
- on the Check It's Alright website checkitsalright.nz
- via information available by phoning 0800 658 628
- with fire danger or fire season signs we change these to reflect season status by adding 'Fire by permit only', 'Total fire ban' or similar messaging.

During periods of elevated and extreme fire danger days, we increase our communication of fire safety and prevention messages. This is to build awareness of the dangers of wildfires and promote positive behaviour changes. Since fire danger/fire risk conditions are locally specific, Districts will make local decisions about the best ways to communicate this to their communities.

We can also target messaging using traditional and digital media, such as social media and on-demand video, at affected areas at the most effective times.

When a fire season change affects public conservation land (PCL), we must also notify the Department of Conservation (DOC) if we intend to declare or revoke a prohibited or restricted fire season on public conservation land. This must also be followed up with a written notification.

Department of Conservation informs visitors of the controls or bans on lighting fires, including for cooking, warmth and campground fires, through notices and advertising.

Fire permits

The information included with a fire permit helps people understand how to light a fire safely and to reduce the risk of their fire burning out of control. Fire permits carry conditions which vary based on the type and size of the proposed fire, along with the current local fire risk conditions. To check and apply for a fire permit, visit firepermit.nz.

Fire risk conditions vary by time and other factors such as fuel, weather and topography, so the acceptable conditions for burning are set for each fire permit.

We may also suspend or cancel fire permits in certain circumstances, such as:

- where fire risk conditions change
- for fire control purposes
- as fire seasons change or we imposed prohibitions.

Under section 190(8) of the Act, granting a fire permit does not impose any liability on Fire and Emergency.

Council by-laws, regional plans, legal covenants, or restrictions

Fire and Emergency must only consider the fire risk conditions when issuing permits. We can't apply other organisations' requirements, so even if we've issued a fire permit, you may still not be allowed to light your fire due to other requirements.

Even if you don't need a fire permit from us, due to an open fire season etc., you may not be able to light fires in some places. You must also follow council by-laws and regional plan rules relating to smoke and air pollution.

Managing smoke nuisance comes under local government jurisdiction and not Fire and Emergency's, unless the smoke is an immediate threat to life. However, we will still promote good practice and suggest alternatives.

There may also be legal covenants or restrictions which restrict the ability to light a fire in some areas, regardless of the fire season – for example, if there are power pylons or other infrastructure nearby.

You will also need private landowner or occupier approval before lighting a fire, even if Fire and Emergency has issued a fire permit.

If there is signage in a location that says to light no fires or equivalent, then you must follow those instructions.

Where relevant, information about applicable bylaws and regional plans is included in the area overview of this document.

When a permit is needed

The need for a fire permit is based on the:

- type of fire
- fire season, or restrictions or prohibitions on fires in the open air.

Fire types

Some fire types may be allowed in restricted and prohibited fire seasons by making them:

- authorised (no permit required)
- permit required

For more information on fire types, see <u>Open air fires – rules and permits</u> on the Fire and Emergency website www.fireandemergency.nz.

Authorised fire types, descriptions and conditions in a restricted fire season

This table lists the fire types that are authorised in a restricted season and the conditions for using them. As long as people using these fire types in a restricted season meet these conditions, they don't need to get a fire permit, because Fire and Emergency doesn't consider them to be fires in open air.

Fire type	Description and conditions
Gas-operated appliances	Manufactured gas-operated appliances, such as barbecues, outdoor fireplaces and outdoor gas heaters.
	Find out more about the safe use of <u>Gas BBQs</u> , <u>cookers and heaters</u> .
Charcoal barbecues or grills	Barbecues or grills that use either charcoal briquettes or natural lump charcoal as their fuel source.
	Conditions
	 Don't use on an apartment balcony, deck, under a roof overhang or within other enclosed areas.
	 You must have a suitable way to extinguish the fire within easy reach – a maximum of 5 metres away.
	You must not leave the fire unsupervised while burning
	If you cannot meet this condition, you must apply for a permit.
Open-top liquid fuel cooker	Examples include (but are not limited to) portable smokers.
	These are usually small portable cooking devices that are liquid-fuelled with an open fuel container either under or in the cooking device.
	Conditions
	Must be on a non-combustible area/base.
	 You must have a suitable way to extinguish the fire within easy reach – a maximum of 5 metres away.
	 Don't light your fire within 3 metres of any part of a building, hedge, shelter belt or any other combustible material.
	You must not leave the fire unsupervised while burning.
	If you cannot meet these conditions, you must apply for a permit.
Non-pressurised liquid-fuelled	Examples include (but are not limited to) frost pot, smudge pot, diesel heater.
heaters	Usually fuelled by diesel, vegetable oil, kerosene or waste oil.
	Conditions
	 Must be at least 3 metres clear of any part of a building, hedge, shelter belt or any other combustible material.
	 Must be placed on a non-combustible surface, not directly on grass or wooden decks.
	You must not use the heater in small, confined areas.
	If refuelling, ensure heater has cooled down before refilling.
	You must not leave the fire unsupervised while burning.
	If you cannot meet these conditions, you must apply for a permit.
Permanent outdoor fireplace Wood-fired pizza oven/wood	Purpose-built or manufactured woodburning fireplace/wood oven with an open front and a vertical smoke vent/chimney.
oven	Generally constructed of concrete, concrete blocks, stone, or bricks, fixed in place (not mobile/movable).
	Usually in home outdoor entertaining areas.
	Conditions
	 Must have a non-combustible hearth or base that extends a minimum of 500 mm either side of the left and right edges and a minimum of 1 metre from the

Fire type	Description and conditions
	front edge of the fire box. This is to stop any burning material falling from the fire box landing onto anything combustible.
	 Smoke vent/chimneys must have a purpose-built manufactured cap, or maximum of 5 millimetre steel mesh fitted in the top to stop any hot ash or embers from escaping.
	• Firewood storage must be in areas not affected by heat from the fire and clear of any possible hot ash or ember-affected areas.
	 You must have a suitable way to extinguish the fire within easy reach – a maximum of 5 metres away.
	You must not leave the fire unsupervised while burning, or
	 It must have a solid or mesh screen/door that prevents any burning material from escaping the fire box.
	 Fireplaces with external construction made of steel must be at least 1 metre clear of any part of a building, hedge, shelter belt or any other combustible material.
	If you cannot meet these conditions, you must apply for a permit.
Movable/	Examples include (but are not limited to) chiminea.
portable free-standing front loading fireplace.	A freestanding front-loading fireplace or oven, usually with a bulbous body – usually has a vertical smoke vent or chimney.
	Conditions
	 Don't light your fire within 3 metres of any part of a building, hedge, shelter belt or any other combustible material.
	 You must have a suitable way to extinguish the fire within easy reach – a maximum of 5 metres away.
	You must not leave the fire unsupervised while burning or
	 It must have a solid or mesh screen/door that prevents any burning material from escaping the fire box.
	If you cannot meet these conditions, you must apply for a permit.
Cultural cooking fires	Conditions
	Examples include hāngi, umu and lovo.
	Conditions
	 Your fire area must be less than 4 square metres.
	 Don't light your fire within 5 metres of any part of a building, hedge, shelter belt or any other combustible material.
	 You must have a suitable way to extinguish it within easy reach – a maximum of 5 metres from your cultural fire.
	 You must not leave the fire unsupervised while burning.
	 On completion of cooking or the purpose required for cooking food the fires must be extinguished.
	If you cannot meet these conditions, you must apply for a permit.
	Find out more about the safe use of <u>Cultural cooking fires</u> .
Braziers Fire pits/bowls	Brazier: a container for hot coals – usually an upright standing or hanging metal bowl or box.
(Recreational)	Fire pit/bowl: a pit dug in the ground, made from stone, brick or metal, or a bowl on an upright stand. Conditions
	Your fire area must be less than 1 square metre.

Fire type	Description and conditions		
	 Where hot embers/ash are able to escape, there must be a non-combustible base/tray that will contain these hot embers or ash, to prevent any risk of fire escaping. 		
	 Don't light your fire within 3 metres of any part of a building, hedge, shelter belt or any other combustible material. 		
	 You must have a suitable way to extinguish it within easy reach – a maximum of 5 metres from your brazier or fire pit/bowl. 		
	You must not leave the fire unsupervised while burning.		
	If you cannot meet these conditions, you must apply for a permit.		
Manufactured or drum incinerators	A drum or container, with a mesh or solid lid designed to prevent the escape of hot ash or fire, often with a vertical smoke vent or chimney; designed exclusively for incineration.		
	Conditions		
	 Don't light your fire within 5 metres of any part of a building, hedge, shelter belt or any other combustible material. 		
	 You must have a suitable way to extinguish it within easy reach – a maximum of 5 metres from your incinerator. 		
	 Smoke vent/chimneys must have a purpose-built manufactured cap or maximum of 5 millimetre steel mesh fitted in the top to stop any hot ash or embers from escaping. 		
	If you cannot meet these conditions, you must apply for a permit.		

Authorised fire types on public conservation land in a restricted fire season

This table lists the fire types that are authorised on public conservation land (PCL) in a restricted fire season and the conditions for using them. As long as people using these fire types in a restricted season meet these conditions, they don't need to get a fire permit, because Fire and Emergency doesn't consider them to be fires in open air.

Fire type	Description and conditions
Gas-operated appliances	Manufactured portable gas-operated appliances, such as butane tramping stoves, gas barbeques and outdoor gas heaters.
	Find out more about the safe use of <u>barbeques and gas cylinders</u> and <u>outdoor</u> <u>gas-operated</u> <u>appliances</u> .
	Conditions
	The gas-fire must not be:
	lit if the appliance is not in full operational condition in accordance with the manufacturer's specifications
	 lit unless on a flat, level surface, stable and solid enough to support the weight of the appliance plus any containers and food used during cooking
	lit unless at least one metre clear of all combustible material
	 lit in conditions where wind or other factors may cause the fire to spread to surrounding flammable material
	left unsupervised while flame is present.
Pressurised liquid appliances	Manufactured portable liquid cookers which use liquid under pressure to fuel the cooker. The type of liquid is not specific (e.g. White spirits, kerosene or methylated spirits) but the delivery mechanism is.
	Note: This excludes <u>cookers using an open top, non-pressurised system.</u>
	Conditions The processing of liquid fire process of the second se
	The pressurised liquid fire must not be:
	 lit if the appliance is not in full operational condition in accordance with the manufacturer's specifications
	 lit unless it is on a flat, level surface, stable and solid enough to support the weight of all the appliance parts plus any containers and food used during cooking
	lit unless at least one metre clear of all combustible material
	 lit in conditions where wind or other factors may cause the fire to spread to surrounding flammable material
	left unsupervised while flame is present and/or the liquid is still turned on.
Campfires in a permanent fireplace	Positioned and constructed by the Department of Conservation (DOC) to minimise the threat of fire spread and located within formally established DOC overnight campsites or daytime amenity areas.
	Conditions
	The campfire in a permanent fireplace must not be:
	lit if the fireplace has any damage that could allow the fire, hot embers, or ash to escape and spread beyond the constructed fireplace
	within three metres of any combustible material

Fire type **Description and conditions** lit where notices and advertising are present which specifically prohibit the lighting of fires lit during a prohibited fire season lit in conditions where wind or other factors may cause the fire to spread to surrounding flammable material left unsupervised while burning and without the ashes being fully extinguished used to burn rubbish. Cooking and Small, open outdoor wood-burning fires are only permitted to be lit on PCL in warming fires remote areas and only if required for essential cooking or survival purposes. As a guide, remote areas for this purpose are considered to be at least 3km from the nearest public road, public vehicle easement accessway or publicly accessible jetty or wharf. Additionally, fires must not be lit in locations fitting the freedom camping criteria, as defined in the Freedom Camping Act (2011). **Conditions** The cooking and warmth fire must not be: more than 0.5 m diameter x 0.5 m height (including wood and flames) within three metres of any tree or any place underneath overhanging vegetation; and within three metres of any log or any dry vegetation lit unless and until the ground surface within three metres of the site of the fire has been cleared of all combustible material lit where notices and advertising are present which specifically prohibit the lighting of fires or specify the lighting of fires only in other types of receptacles or places lit in National Parks which have bylaws prohibiting the lighting of wood burning fires in the open air lit during a prohibited fire season lit in conditions where wind or other factors may cause the fire to spread to surrounding flammable material left unsupervised without the ashes being fully extinguished used to burn rubbish. Note: This only applies to small open fires (as described above). Solid fuel fires, front loaded portable fires, non-gas barbecues or chimineas are all prohibited fire types on Public Conservation Lands at all times. Find out more about the safe use of campfires.

Authorised fire types, descriptions and conditions in a prohibited fire season

This table lists the fire types that are authorised in a prohibited season and the conditions for using them. As long as people using these fire types in a prohibited season meet these conditions, they don't need to get a fire permit, because Fire and Emergency doesn't consider them to be fires in open air.

Fire type	Description and conditions
Gas-operated appliances	Manufactured gas-operated appliances, such as barbecues, gas outdoor fireplaces and outdoor gas heaters. Conditions
	Find out more about the safe use of Gas BBQs, cookers and heaters.
Charcoal barbecues or grills	Barbecues or grills that use either charcoal briquettes or natural lump charcoal as their fuel source.
	Conditions
	 Don't use on an apartment balcony, deck, under a roof overhang or within other enclosed areas.
	 You must have a suitable way to extinguish the fire within easy reach – a maximum of 5 metres away.
	You must not leave the fire unsupervised while burning.
	If you cannot meet these conditions, you must apply for a permit.
Open top liquid fuel cooker	Examples include (but are not limited to) portable smokers.
	These are usually small portable cooking devices that are liquid-fuelled with an open fuel container either under or in the cooking device.
	Conditions
	Must be on a non-combustible area/base.
	 You must have a suitable way to extinguish the fire within easy reach – a maximum of 5 metres away.
	 Don't light your fire within 3 metres of any part of a building, hedge, shelter belt or any other combustible material.
	You must not leave the fire unsupervised while burning.
Non-pressurised	Examples include (but are not limited to) frost pot, smudge pot, diesel heater.
liquid-fuelled heaters	Usually fuelled by diesel, vegetable oil, kerosene or waste oil.
	Conditions
	 Must be at least 3 metres clear of any of any part of a building, hedge, shelter belt or any other combustible material.
	Must be placed on a non-combustible surface, not directly on grass or wooden decks.
	You must not use the heater in small, confined areas.
	If refuelling, ensure heater has cooled down before refilling.
	You must not leave the fire unsupervised while burning.
	If you cannot meet these conditions, you must apply for a permit.

Fire type	Description and conditions		
Permanent outdoor fireplace	Purpose-built or manufactured woodburning fireplace/wood oven with an open		
Wood-fire pizza oven/wood	front and a vertical smoke vent/chimney.		
oven	Generally constructed of concrete, concrete blocks, stone, or bricks, fixed in place (not mobile/movable).		
	Usually in home outdoor entertaining areas.		
	Conditions		
	• Must have a non-combustible hearth or base that extends a minimum of 500 mm either side of the left and right edges and a minimum of 1 metre from the front edge of the fire box. This is to stop any burning material falling from the fire box landing onto anything combustible.		
	 Smoke vent/chimneys must have a purpose-built manufactured cap, or maximum of 5 millimetre steel mesh fitted in the top to stop any hot ash or embers from escaping. 		
	• Firewood storage must be in areas not affected by heat from the fire and clear of any possible hot ash or ember-affected areas.		
	• You must have a suitable way to extinguish the fire within easy reach – a maximum of 5 metres away.		
	You must not leave the fire unsupervised while burning, or		
	• It must have a solid or mesh screen/door that prevents any burning material from escaping the fire box.		
	 Fireplaces with external construction made of steel must be at least 1 metre clear of any part of a building, hedge, shelter belt or any other combustible material. 		
	If you cannot meet these conditions, you must apply for a permit.		
Movable/	Examples include (but are not limited to) chiminea.		
portable free-standing front- loading fireplace.	A freestanding front-loading fireplace or oven, usually with a bulbous body – usually has a vertical smoke vent or chimney.		
	Conditions		
	• Don't light your fire within 3 metres of any part of a building, hedge, shelter belt or any other combustible material.		
	• You must have a suitable way to extinguish that will easily reach it, a maximum of 5 metres away.		
	You must not leave the fire unsupervised while burning or		
	• It must have a solid or mesh screen/door that prevents any burning material from escaping the fire box.		
	If you cannot meet these conditions, you must apply for a permit.		
Cultural cooking fires	Examples include hāngi, umu and lovo.		
	Conditions		
	Your fire area must be less than 4 square metres.		
	Don't light your fire within 5 metres of any part of a building, hedge, shelter belt or any other combustible material.		
	• You must have a suitable way to extinguish it within easy reach – a maximum of 5 metres from your cultural fire.		
	You must not leave the fire unsupervised while burning.		
	On completion of cooking or the purpose required for cooking food the fires must be extinguished.		
	If you cannot meet these conditions, you must apply for a permit.		
	Find out more about the safe use of cultural cooking fires –fireandemergency.nz > <u>Traditional or cultural use of fire</u> .		
	1		

Authorised fire types on public conservation land in a prohibited fire season

This table lists the fire types that are authorised on public conservation land (PCL) in a prohibited fire season and the conditions for using them. As long as people using these fire types in a prohibited season meet these conditions, they don't need to get a fire permit, because Fire and Emergency doesn't consider them to be fires in open air.

Fire type	Description and conditions	L
Gas-operated appliances	Manufactured gas-operated appliances, such as barbeques, outdoor fireplaces and outdoor gas heaters.	
	Find out more about the safe use of <u>Gas BBQs</u> , <u>cookers and heaters</u> .	

Permits in prohibited fire seasons or during prohibitions under section 52

Fire and Emergency may grant permits:

- during a prohibited fire season, or
- when there is a prohibition under <u>section 52</u> of the Act but the fire or activity is necessary to prevent, reduce, or overcome any hazard to life or because of any other serious emergency.

We may grant fire permits during a prohibited fire season if weather or other conditions have temporarily reduced the fire hazard, so as to make it apparently safe to light a fire.

Note: Fire and Emergency may grant permits for the purposes of assisting compliance with other legislation such as Bio-security measures. For example:

The Management Agency for the American Foulbrood (AFB) Pest Management Plan implements the Biosecurity (National American Foulbrood Pest Management Plan) Order 1998.

- Where AFB is discovered, beekeepers have an obligation within 7 days of becoming aware of that case to destroy all honeybees, bee products, and appliances associated with that infected honeybee colony by burning.
- If it's a PROHIBITED fire season Fire and Emergency New Zealand will promptly (24hrs) produce a District Manager-approved special Fire Permit to Burn during a prohibited season, under biosecurity emergency response status.

Permits issued in a prohibited fire season (e.g. for biosecurity reasons) remain active when the fire season changes.

Applying for a permit

To check if a fire permit is required, use the website <u>checkitsalright.nz.</u> If you need a permit, this site will automatically take you to the fire permits website.

When you know you need a fire permit, you can apply:

- online through Fire and Emergency's fire permitting system firepermit.nz
- over the phone 0800 658 628. Your application is then completed in the online system on your behalf
- in person, by asking local Fire and Emergency fire permitting personnel for a fire permit
- by email or post, using the manual <u>fire permit application form</u>. You can print and complete the form by hand or complete the editable pdf and send it back to us.

Assessment

The fire permit assessors will make a risk-based decision about whether a desk-based assessment or an onsite inspection of the burn location is required before deciding to grant or refuse the fire permit. Note: Where an application has multiple burn locations, they must consider each location.

The assessor must inspect a permit applications if:

- they have insufficient information to make a desk-based assessment, or
- where any of the following apply to the proposed fire:
- it is during a prohibited fire season
 - o it requires a burn plan
 - o it is in a location where the predominant fuel type is considered to be of high flammability
 - o it is in a location that is adjacent to areas of significant commercial or environmental values
 - o it involves multiple fires burning at the same time in different locations on a property
 - o it is located on steep or complex terrain
 - it involves burning large amounts of material unless the applicant has a history of successfully managing similar fires.

The follow additional factors can be considered to be fire risk conditions or relevant fire control matters:

- The environment around the burn site
- The actual site area and boundaries of the proposed burn
- Other property and/or values at risk from a possible escaped fire
- Other relevant hazards
- Time of ignition, light-up sequence and method of the proposed fire
- Potential fire behaviour and rate of fire spread
- Firebreaks around the area to be burnt
- Resources available to carry out the burn safely and effectively
- The applicant's understanding of the risks associated with the proposed fire, and their ability to manage those risks effectively.

Prescribed burn plans may be required for complex and higher-risk burns, e.g. land clearing. They help the person proposing to burn to:

- go through a planning process
- consider how to undertake the proposed fire safely.

The applicant is responsible for developing the <u>prescribed burn plan</u>. However, we can advise them what the plan should contain to carry out the proposed fire safely.

Mandatory conditions

Every permit must contain standard conditions that are required by the <u>Fire and Emergency New Zealand</u> (<u>Fire Permits</u>) <u>Regulations 2017</u> and cannot be removed. These are:

- You must not light a fire in fire risk conditions that make it likely that the fire will spread beyond the limits of the location or property specified in the permit as the location of the fire.
- If this permit was issued for a proposed fire in an area which is in a restricted fire season:
- it is suspended if we declare a prohibited fire season or prohibit fire in open air
 - o you must, immediately before lighting a fire, make reasonable efforts to confirm that, in the location of the fire:
 - no prohibited fire season is in place; and
 - no prohibition on the lighting of fires in open air is in place.

If the fire permit is issued when fire has been prohibited in open air (section 52 (1) of the Act) the following condition must be included on the permit:

 immediately before lighting a fire you must make reasonable efforts to confirm that no restricted or prohibited fire season under <u>section 56</u> (1) of the Act is in place in the location of the fire. Use <u>Checkitsalright.nz</u>.

The permit will also include a condition to notify the Communications Centre immediately before lighting the fire. For example:

- notify us before lighting the fire using the text code or email links provided or at https://www.firepermit.nz/FENZ/Default.aspx.
- call Southern fire communications on 03 341 0266.

For fire permits where the public are likely to notice the fire call 111, we prefer you notify us electronically. For example, where the fire :

- is close to a road, or to other houses or buildings
- covers a large area, such as land clearing.

During an open fire season, you can notify us by contacting the <u>fire communications centre</u>, or preferably by clicking **Lighting a fire in an open season** on firepermit.nz and completing the **Permit Activation** form.

These notifications are flagged within the call centre system, so if they get a 111 call, it's clear there is a permitted/controlled fire.

Fire hazard removal

Sometimes, Fire and Emergency reasonably considers that vegetation, or some other thing, is a fire hazard, meaning that it is likely to endanger people or property by increasing the risk of outbreak or spread of fire. In these situations, we can require that the vegetation or thing be removed or destroyed.

We will work with affected people to fix the issue first, but we're authorised under <u>section 65</u> of the Act to legally require action. You then have one month to fix the problem, although you can appeal against the requirement. You must appeal within 14 days and your appeal will be handled through Fire and Emergency's dispute resolution scheme.

Our fire hazard removal powers apply to anything on the land, but not to anything on or inside a building. Local councils have the authority to address fire risk related to buildings, such as hoarding.

If it's urgent (an imminent danger) we can tell you, and immediately fix the problem ourselves to keep people and property safe.

Reporting fire hazards

Anyone who becomes aware of a fire hazard, or is worried that something is a fire hazard, can report it to Fire and Emergency.

To do this:

- 1. Go to Fire hazards in your community.
- 2. Scroll down the page and choose Submit a Fire Hazard Assessment Request.
- 3. At the bottom of the page, under Report a Potential Fire Hazard, click Start process.
- 4. Complete the 'Potential Fire Hazard Advice' form.

Assessment of fire hazards

Fire and Emergency will assess whether there is a potential for the fuel to harm people or damage property if a fire starts. We will assess the likelihood of a fire starting and the consequences in terms of risk to human life, structures and other values.

We use an assessment tool to provide a structured framework for determining whether:

- it is appropriate for us to exercise our fire hazard removal powers under sections 65–68 of the Act
- it is more appropriate to educate the complainant or occupier/owner of the location of the potential fire hazard on how to mitigate risks from fires
- to refer the matter to another jurisdiction
- no further action is required.

Initial review

The assessor starts by answering four key questions:

- Is the potential hazard:
- trees close to power lines, or
 - o hoarding inside a building?

If yes, then the hazard is referred to the relevant lines company or local council for action.

- Is the material involved likely to pose a risk to life or property through ignition without spreading? This covers fuel types that are likely to endanger adjacent or downwind properties (either through creating significant health concerns or possible contamination damage), without spreading. This could be due to smoke toxicity or high intensity of burning.
- Is there sufficient material of appropriate type and composition to support a fire spreading to adjacent property or values? This captures the spread potential, taking into consideration the physical properties of the fuel as well as the general topography and onsite conditions. That includes continuity, size and shape, fuel load and flammability, as well as likely direction of fire travel.
- Is the burning material likely to produce enough heat to cause damage to property? Gives consideration to the fire having sufficient energy to actually cause damage to property if spread to it, or to compromise the health of property users.

Risk assessment matrix

If it's appropriate, we then use a risk assessment matrix. This involves:

- assigning a risk of ignition rating, where 'rare' is a low rating and 'almost certain' is a high rating
- assigning a likely consequence rating for each component, and using the highest value of:
- human life at risk
 - structure at risk
 - other values at risk
 - using the risk of ignition and likely consequence ratings to determine the risk assessment score in the matrix

		Likely consequence (highest consequence rating)				
		1	2	3	4	5
rating	5	5	10	15	20	25
	4	4	8	12	16	20
ignition	3	3	6	9	12	15
of	2	2	4	6	8	10
Risk	1	1	2	3	4	5

using the risk assessment matrix score to determine the next course of action.

Score	Next course of action	
1-5	No further action.	
6, 8, 9	Consider providing information/education to occupier/owner/complainant on how to mitigate risks from fire.	
10, 12	Provide information/education to occupier/owner/complainant on how to mitigate risks from fire.	
15, 16	Consider issuing a <i>Fire hazard removal notice</i> (s 65), otherwise provide information/education to the occupier/owner /complainant on how to mitigate risks from fire.	
20, 25	May issue a voluntary compliance letter citing a timeframe to meet that compliance. Failure to comply means the assessor must issue a <i>Fire hazard removal notice (s 65)</i> . Consider if an <i>Imminent danger notice (s 68)</i> is appropriate.	

Outcomes from the fire hazard assessment

The assessment will recommend one of the following courses of action:

- 1. No further action, because the vegetation or other thing does not present a fire hazard, or imminent danger. The matter may be referred to another agency, such as the local council if appropriate, e.g. hoarding or vermin infestation.
- 2. Providing education and information to the occupier or owner of the land, and/or to the complainant, on how to mitigate any risks from fire. We would do this where the notice threshold has not been reached but the assessment indicates that proactive action would be helpful.
- 3. Giving the occupier or owner of the land the opportunity to voluntarily mitigate the risk within an appropriate time period. We would do this if the threshold for issuing a Fire hazard removal notice (section 65) has been met. If the occupier or owner won't do this voluntarily, we will issue them with a Fire hazard removal notice (section 65). This notice gives them one month to remove or destroy the vegetation or other thing increasing the risk of the outbreak or spread of fire.
- 4. Give the owner or occupier of the land verbal notice that we are taking immediate action to remove or destroy any vegetation or other thing on the land that is a source of imminent danger under <u>section 68</u>. We would only use this power when there is an 'almost certain' likelihood of a fire starting or spreading at any moment that would put life or property at risk.

Note: We will use this power very rarely.

Powers of entry

We will not enter private property without permission from the occupier other than to knock on the front door or other entry point to find and speak with an occupier.

If the occupier doesn't give us permission or we can't find them, we will attempt to assess the potential fire hazard from outside of the property. For example, we might view it from the roadside or from a neighbouring property if the neighbour consents to us entering their property.

If we need to, a Fire and Emergency inspector can enter and inspect land that is not a home or marae (or a building associated with a marae) to determine whether certain materials (including timber, dry plant cuttings and other flammable material) are being stored outside a building in a way the creates a fire hazard to the building, another building, or to any road or other public place (see <u>regulation 13(4)</u> of the <u>Fire and Emergency New Zealand (Fire Safety, Evacuation Procedures, and Evacuation Schemes)</u>
Regulations 2018).

A Fire and Emergency inspector must obtain a warrant to enter and inspect land that is a home or marae (or a building associated with a marae).

We can take photographs of private land (or things on private land) from public land as long as we don't take pictures of an area or thing that a person can reasonably expect to be private (e.g. a photo that includes a view into a shower or a secluded area where someone is sunbathing).

Fire hazard removal notice (section 65)

A fire hazard removal notice (<u>section 65</u>) is formal written notification under <u>section 65</u> of the Act to an occupier or owner of land that they must remove or destroy the 'vegetation or other thing' that we've assessed as meeting the threshold for issuing a notice.

The notice:

- describes the vegetation or other thing that must be removed or destroyed, including a map if practicable identifying the specific location or extent of the vegetation or other thing
- explains the risk that Fire and Emergency reasonably considers that the vegetation or other thing presents
- specifies the actions that must be taken to mitigate the fire hazard risk, e.g. how much vegetation must be removed or destroyed.

Before we issue a fire hazard removal notice, we will always try to negotiate with the occupier or owner to give them an opportunity to fix the issue voluntarily.

The occupier of the land where the fire hazard is located is primarily responsible for removing or destroying it. If the land is unoccupied, then the responsibility passes to the owner of the land.

Occupier, in relation to any place or land, means any person in lawful occupation of that place or land; and includes any employee or other person acting under the authority of any person in lawful occupation of that place or land.

Imminent danger notice (section 68)

An Imminent danger notice is verbal notification under <u>section 68</u> of the Act to an occupier or owner of land that Fire and Emergency is going to enter the land and remove or destroy any vegetation or other thing on land that we consider is a source of imminent danger from fire to life, property, or any road.

Anyone receiving the verbal notice should be able to understand:

- that Fire and Emergency has decided that [description of fire hazard] is a source of imminent danger to [life, property, and/or road]
- why the fire hazard is a source of imminent danger
- that Fire and Emergency has arranged for the [removal or destruction] of the fire hazard under <u>section</u>
 68 of the Act by [name of contractor] on [date]
- any arrangements for the storage of items removed from the land, and the terms under which the owner/occupier can retrieve those items.

In the event of an actual fire, we can use all of our powers to deal with the emergency, including <u>sections</u> 42 and 43 to remove vegetation or material without telling you.

Firebreaks

Fire and Emergency has the authority under <u>section 62</u> of the Act to require landholders to make or clear firebreaks on the landholder's land, or keep them clear if we think it's needed for fire control. This can include green firebreaks of strips of low flammability or removing all vegetation down to mineral earth.

Sections <u>63–68</u> of the Act explain appeal provisions and compliance pathways.

We use our <u>Firebreaks policy and guideline</u> to apply the relevant science-based calculation to check if a fire break is the right solution. The policy guides us on working closely with affected landholders to work towards a voluntary solution.

Fire and Emergency has powers to:

- require compliance
- make or clear any firebreak
- issue an infringement notice if compliance is not reached voluntarily.

Note: This power relates to making and clearing firebreaks outside of incident response – before a fire happens. Our powers during response in <u>section 43</u> allow us to create firebreaks as needed to prevent the spread of fire.

Regulatory compliance

Fire and Emergency's role

The Act gives Fire and Emergency compliance and enforcement responsibilities, and powers to support interventions in cases of non-compliance. In line with this, we have developed a comprehensive Risk Reduction Strategy, supported by a Regulatory compliance policy. Our Regulatory compliance guide has details of our approach to compliance.

Our compliance activities generally focus on education and awareness first, followed by issuing warnings. If compliance is still an issue, then we may use more formal enforcement powers.

If there are cases of serious or repeated non-compliance, we may use infringement notices or prosecute. For more information on our regulatory compliance policies and procedures and other relevant topics, visit Regulatory compliance.

Contact Fire and Emergency

In case of an emergency please call 111

General enquiries and questions

- Recruitment/volunteering
- Fire safety information
- Fire permits and seasons
- Evacuation schemes
- Request for access to the site of an emergency.

Submit a general enquiry or question or call 04 496 3600.

Lodge a complaint

https://www.fireandemergency.nz/contact-us/complaints/

Fire hazards

- Complete <u>this online form</u>
- You can also call the Regulatory Compliance Group on 0800 336 942.

Local contacts for this plan

Local contacts specific to this fire plan are included with the area information in this document.



Glossary

4Rs – Reducing risk, ensuring response readiness, providing emergency response and making coordinated efforts to enable recovery following an emergency.

Build-up Index (BUI) – A component of the Fire Weather System. This index shows the amount of fuel available for combustion, indicating how the fire will develop after the initial spread. It is calculated using the Duff Moisture and Drought Code.

Duff Moisture Code (DMC) – A numerical rating of the average moisture content of loosely compacted organic layers of moderate depth. This code gives an indication of fuel consumption in moderate duff layers and medium-size woody material.

Firebreak – A natural or artificial physical barrier against the spread of fire from or into any area of continuous flammable material – e.g., a track bulldozed clear of all vegetation.

Fire control – Preventing, detecting, controlling, and putting out fire, and protecting persons and property from fire.

Fire control powers – Our ability to legally require people to stop doing things that increase the risk of a fire – e.g. restricting where and when they can use fire, requiring vegetation to be removed to prevent the spread of fire, etc.

Fire danger – A rating of how difficult a fire will be to control once it starts – e.g. low to extreme: low being easy to contain, extreme very difficult to contain.

Fire Danger Rating System - A relative class denoting the potential rates of spread, or suppression difficulty for specific combinations of temperature, relative humidity, drought effects and wind speed, indicating the relative evaluation of fire danger.

Fire environment – The surrounding conditions, influences, and modifying forces of topography, fuel, and weather that determine fire behaviour.

Fire hazard – Vegetation or other thing on the land that Fire and Emergency reasonably considers likely to endanger persons or property by increasing the risk of the outbreak or spread of fire.

Fire in open air – Fire that isn't in a fireplace in a building or structure or isn't in something else that Fire and Emergency says is not in the open air.

Fire risk conditions - Weather or other conditions that will, or are likely to, endanger persons or property by increasing the risk of the outbreak or spread of fire.

Fire seasons – Period when we restrict or prohibit the use of fire in the open air. Areas that are not in a Restricted or Prohibited fire season are in an Open fire season. Can also refer to the October to May period when fires are more likely.

Fire weather – Weather conditions which influence fire ignition, behaviour and suppression.

Fire Weather System – Numerical values that indicate weather and fuel conditions that influence fire behaviour, which feeds into the Fire Danger Rating System.

Grass curing (GC) – A component of the Fire Weather System. Grass goes through a natural process where after flowering/seeding it changes colour as it dies off. This process is known as 'curing.' The degree of curing (%) is the portion of dead grass vs live. Dead grass allows fire to spread easily.

Important Bird Areas (IBAs) – Sites recognised as internationally important for bird conservation and known to support key bird species and other biodiversity. Legal protection, management and monitoring of these crucial sites are all important targets for action. Many bird species may be effectively conserved by these means.

Land cover – What covers the land – trees, grasslands, scrub, residential property.

Land use – How the land is used – e.g. primary production (farming), forestry, residential, industrial.

Local area – The area within the boundaries of a local advisory committee that are set in accordance with section 16 of the Act.

Primary production – Livestock farming for dairy, meat and wool. Horticulture, including kiwifruit, apples, avocados, grapes for wine production, vegetables, arable and seed crops, other horticultural crops, cut flowers, and other animal products. Also includes forestry, but this is dealt with separately in fire plans.

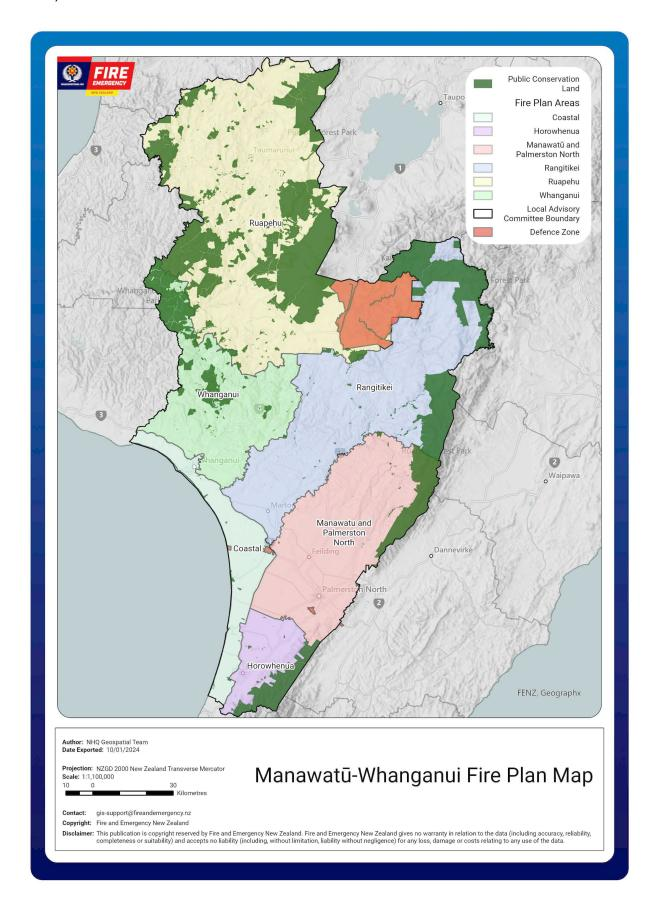
Public conservation land (PCL) – Land used for conservation purposes, including National Parks and forest parks. Often managed by Department of Conservation or the regional council.

Remote Automatic Weather Station (RAWS) – Weather station that automatically provides the data used to determine weather and fuel conditions. Results are available from https://fireweather.niwa.co.nz and products such as Eco Connect.

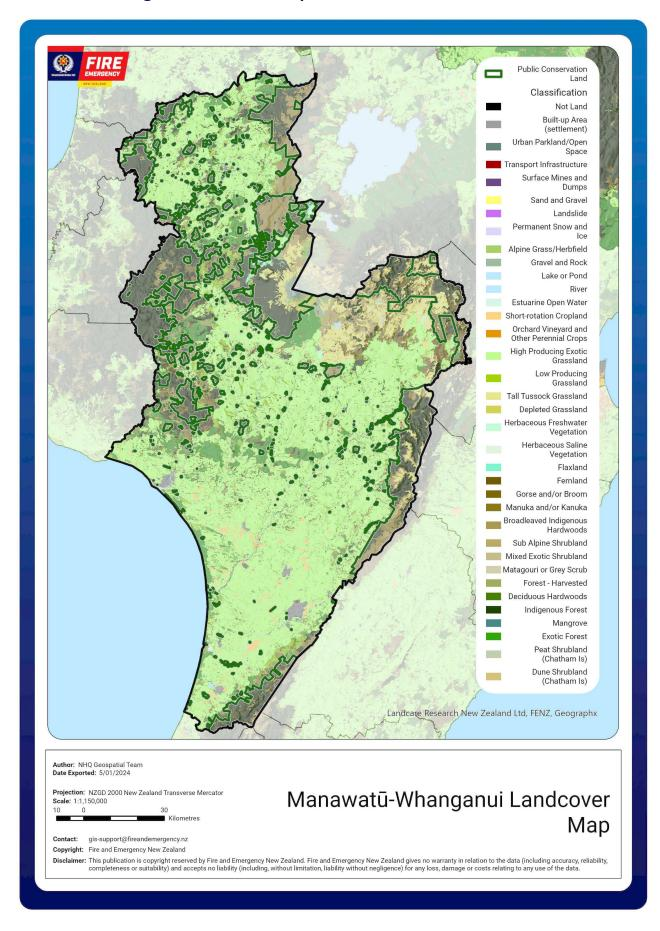
Scientific Reserves – Per the <u>Reserves Act 1977</u>, the principal purpose of these reserves is the protection and preservation in perpetuity of areas for scientific study, research, education and the benefit of the country.

Manawatū-Whanganui information

This section contains the information specific to this fire plan area, including an overview of the area as a whole, and more detailed information for each of the zones within the area.



Manawatū Whanganui land cover map



Area overview

Geography

The Manawatū-Whanganui local area has the same boundaries as the Horizons (Manawatū-Whanganui) Regional Council, except for Tararua, which is included in the Hawke's Bay local area and their fire plan.

Manawatū-Whanganui is vast area with a diverse landscape, making up 7 percent of the nation's landmass. The region covers a large part of the central to lower North Island, stretching from Ruapehu right down to Horowhenua and across to the Tararua Ranges. It is home to a wide variety of landscapes from mountains and ranges to fertile coastal floodplains. The 1.8-million-hectare area also includes tussock grassland, indigenous and exotic scrub, crop and vegetable production, natural bare areas, water bodies, and urban areas.

The area includes a variety of landscape formations. Districts close to the Volcanic Plateau are higher and more rugged, often subject to harsh temperatures in winter. The Manawatū District has a much gentler topography, consisting mainly of the flat, tree studded Manawatū Plains that run between the ranges and the sea. Manawatū-Whanganui is one of the most important pastoral areas in New Zealand, its status recognised when the government opened the Massey Agricultural College in the 1920s.

Three major rivers divide the region: Whanganui (290 km), Manawatū (182 km) and Rangitīkei (241 km). Whanganui River is the second-longest river and has the second-largest catchment in the North Island, draining most of the inland region west of Lake Taupō. There are few roads in this area, which contains some of the largest surviving areas of native bush in the North Island.

The region includes a series of mountain ranges, notably the Tararua and the Ruahine Ranges and the three major active volcanoes of the North Island. Mount Ruapehu at 2,797 m is the tallest mountain in the North Island, Ngāuruhoe 2,291 m and Tongariro 1,968 m. During the last 100 years Ruapehu has experienced six significant eruptions, and last erupted in 1995 and 1996.

The region has a comparatively mild climate with greater climatic extremes inland. In summer the region is warm, with a maximum mid-summer daily average of between 20.1 and 22.9°C. In the winter the minimum mid-winter daily average for coastal areas is 4.0 to 7.9°C, while inland areas are considerably colder. Rainfall on the plains is slightly below average, with Palmerston North receiving 960 mm, while the rest of the region receives the New Zealand average rainfall of 1,000–2,000 mm.

The region contains areas of great ecological significance, reflected in the designation of approximately a seventh of its land area as part of the nation's conservation estate. Tongariro National Park is the largest park in the region (795.98 km²) and is the oldest national park in the country, established in 1887. Whanganui National Park is slightly smaller (742.31 km²) and was established 99 years later when a series of reserves were incorporated into one area and given national park status.

Demographics

Demographics help us understand how our communities use fire, and the type of support they might need and how we communicate with them.

The biggest centre of population is the city of Palmerston North, an important service city for the southern North Island as a whole, with a population of 88,300 followed by Whanganui with 47,300.

Zones

Because of the different fire risk conditions that exist in different parts of the fire plan area, the area is divided into a number of different fire season zones to allow for appropriate fire control measures to be applied locally:

- Ruapehu
- Whanganui
- Rangitikei
- Manawatū/Palmerston North
- Horowhenua
- Manawatū/Whanganui Coastal
- Public conservation land
- Defence Zones

Each zone is described and its relevant trigger thresholds and other factors for changing fire seasons are listed in the Appendices.

New Zealand Defence Force

Fire and Emergency has entered into an operational service agreement with the New Zealand Defence Force. The New Zealand Defence Force exercises fire control powers in relation to certain Defence Areas listed in a schedule to the agreement, where they have their own fire plans.

Within the Manawatū-Whanganui local area, activities in the following Defence Areas are subject to New Zealand Defence Force fire control powers, including fire permit requirements:

- Ohakea Airbase
- Raumai Air Weapons Range
- Waiouru Military Training Area
- Linton Military Camp/Makomako

Any New Zealand Defence Force activities, including training activities, in other Defence Areas are subject to Fire and Emergency's fire permit requirements, though not our other fire control powers.

Further information about the boundaries of the defence areas and applicable fire controls is available through https://www.nzdf.mil.nz/media-centre/contact-us/

Frequency of elevated fire danger

On average, this area experiences:

- 38 days of extreme fire danger
- 75 days of very high fire danger

Schedule of stakeholders

This schedule of stakeholders includes those who should be involved in the creation of these fire plans and their amendments or consulted before making use of the powers of section 52 of the Fire and Emergency New Zealand Act 2017, or notified when this happens. Zone-level stakeholders are listed with each zone description.

When we say	What we mean is
Consult while amending plan	You will have the opportunity for input into the fire plan before it is released for public consultation. Can include workshops and other opportunities to contribute. Note: not all or any inputs are guaranteed to be used. Fire and Emergency New Zealand reserves the right to determine the best outcome for all communities.
Public consultation	You will have the opportunity to comment during the 4-week public consultation period.
Consult during decision making	The plan to change to a prohibited fire season or use section 52 will be discussed with you before it is implemented.
Notify of decision	You will be contacted directly when there is a change to a prohibited fire season, or when section 52 is implemented.
Notify using public channels	You will find out about the change in fire season etc. the same way as other members of the public.

National-level stakeholders

Stakeholders who have an interest in this fire plan area but are managed at national level.

Stakeholder	Fire plan development	Fire plan amendment	Changing fire season to prohibited	Section 52 fire prohibitions	Section 52 restrictions/ prohibitions on activities
Department of Conservation	Consulted while creating plan	Consult while amending plan	Consult during decision making	Consult during decision making	Consult during decision making
NZ Defence Force	Consulted while creating plan	Consult while amending plan	Consult during decision making	Consult during decision making	Consult during decision making
Environmental Protection Authority	Consulted while creating plan	Consult while amending plan	Notify using public channels	Notify using public channels	Notify using public channels
Federated Farmers NZ	Public consultation	Consult while amending plan	Consult during decision making	Consult during decision making	Consult during decision making

Stakeholder	Fire plan development	Fire plan amendment	Changing fire season to prohibited	Section 52 fire prohibitions	Section 52 restrictions/ prohibitions on activities
Land Information NZ	Consulted while creating plan	Consult while amending plan	Notify using public channels	Notify using public channels	Notify using public channels
Taituarā - Local Govt Professionals Aotearoa (SOLGM)	Consulted while creating plan	Consult while amending plan	Notify using public channels	Notify using public channels	Notify using public channels
Local Government NZ	Consulted while creating plan	Consult while amending plan	Notify using public channels	Notify using public channels	Notify using public channels
Forest Owners Association	Consulted while creating plan	Consult while amending plan	Consult during decision making	Consult during decision making	Consult during decision making
Ministry for Primary Industries - Te Uru Rākau New Zealand Forest Service	Consulted while creating plan	Consult while amending plan	Notify of decision	Notify of decision	Consult during decision making
NZ Farm Forestry Association	Public consultation	Consult while amending plan	Consult during decision making	Consult during decision making	Consult during decision making
Te Puni Kōkiri	Public consultation	Consult while amending plan	Notify using public channels	Notify using public channels	Notify using public channels
Ngā Whenua Rāhui	Public consultation	Consult while amending plan	Notify using public channels	Notify using public channels	Notify using public channels
Waka Kotahi NZ Transport Agency	Public consultation	Consult while amending plan	Notify using public channels	Notify using public channels	Consult during decision making
New Zealand Police	Public consultation	Public consultation	Notify of decision	Notify using public channels	Notify using public channels

If your organisation should be involved in fire plans at a national level, please contact us.

Area-level and zone-level stakeholders

This list is for stakeholders who have an interest in the fire plan area or in specific zones. Fire and Emergency undertakes to consult as indicated for each zone's stakeholders.

Stakeholder	Fire plan development	Fire plan amendment	Changing fire season to prohibited	Section 52 fire prohibitions	Section 52 restrictions/ prohibitions on activities
Department of Conservation	Public consultation	Consult while amending plan	Consult during decision making	Consult during decision making	Consult during decision making
NZ Defence Force:					
LintonŌhakeaRaumai Training AreaWaiouru	Public consultation	Consult while amending plan	Consult during decision making	Consult during decision making	Consult during decision making
NZ Farm Forestry Association	Public consultation	Consult while amending plan	Consult during decision making	Consult during decision making	Consult during decision making
NZ Carbon Farming	Public consultation	Consult while amending plan	Consult during decision making	Consult during decision making	Consult during decision making
Forest 360	Public consultation	Consult while amending plan	Consult during decision making	Consult during decision making	Consult during decision making
John Turkington Forestry Ltd	Public consultation	Consult while amending plan	Consult during decision making	Consult during decision making	Consult during decision making
Ernslaw One Ltd	Public consultation	Consult while amending plan	Consult during decision making	Consult during decision making	Consult during decision making
Ruapehu District Council	Public consultation	Consult while amending plan	Consult during decision making	Consult during decision making	Consult during decision making
Rangitīkei District Council	Public consultation	Consult while amending plan	Consult during decision making	Consult during decision making	Consult during decision making
Whanganui District Council	Public consultation	Consult while amending plan	Consult during decision making	Consult during decision making	Consult during decision making

Stakeholder	Fire plan development	Fire plan amendment	Changing fire season to prohibited	Section 52 fire prohibitions	Section 52 restrictions/ prohibitions on activities
Manawatū District Council	Public consultation	Consult while amending plan	Consult during decision making	Consult during decision making	Consult during decision making
Palmerston North City Council	Public consultation	Consult while amending plan	Consult during decision making	Consult during decision making	Consult during decision making
Horowhenua District Council	Public consultation	Consult while amending plan	Consult during decision making	Consult during decision making	Consult during decision making
Horizons Regional Council	Public consultation	Consult while amending plan	Consult during decision making	Consult during decision making	Consult during decision making
lwi: Listed as indicated in individual zone	Public consultation	Consult while amending plan	Consult during decision making	Consult during decision making	Consult during decision making
Local Civil Defence and Emergency Management	Public consultation	Consult while amending plan	Consult during decision making	Consult during decision making	Consult during decision making
Public	Public consultation	Public consultation	Notify via public channels	Notify via public channels	Notify via public channels
Zone-specific – Ruapehu					
Zone iwi Te Korowai o Wainuiārua Ngāti Hāua Ngāti Hauaroa Ngāti Rangi Ngāti Tūwharetoa Ngāti Tamakōpiri Ngāti Whitikaupeka Ngāti Maniapoto Ngāti Uenuku	Public consultation	Consult while amending plan	Consult during decision making	Consult during decision making	Consult during decision making

Stakeholder	Fire plan development	Fire plan amendment	Changing fire season to prohibited	Section 52 fire prohibitions	Section 52 restrictions/ prohibitions on activities
NZ Defence Force, Waiouru	Public consultation	Consult while amending plan	Consult during decision making	Consult during decision making	Consult during decision making
NZ Carbon Farming	Public consultation	Consult while amending plan	Consult during decision making	Consult during decision making	Consult during decision making
Ernslaw One Ltd	Public consultation	Consult while amending plan	Consult during decision making	Consult during decision making	Consult during decision making
John Turkington Forestry Ltd	Public consultation	Consult while amending plan	Consult during decision making	Consult during decision making	Consult during decision making
Zone-specific – Whanganui					
 Zone iwi Te Ātihaunui a Pāpārangi Te Korwai o Wainuiārua Ngāti Hāua Ngāti Hauiti Ngā Rauru kītahi Ngāti Uenuku 	Public consultation	Consult while amending plan	Consult during decision making	Consult during decision making	Consult during decision making
Whanganui District Council	Public consultation	Consult while amending plan	Consult during decision making	Consult during decision making	Consult during decision making
Ernslaw One Ltd	Public consultation	Consult while amending plan	Consult during decision making	Consult during decision making	Consult during decision making
Forest 360	Public consultation	Consult while amending plan	Consult during decision making	Consult during decision making	Consult during decision making
NZ Carbon Farming	Public consultation	Consult while amending plan	Consult during decision making	Consult during decision making	Consult during decision making
PF Olsen	Public consultation	Consult while amending plan	Consult during decision making	Consult during decision making	Consult during decision making

Stakeholder	Fire plan development	Fire plan amendment	Changing fire season to prohibited	Section 52 fire prohibitions	Section 52 restrictions/ prohibitions on activities
John Turkington Forestry	Public consultation	Consult while amending plan	Consult during decision making	Consult during decision making	Consult during decision making
Zone-specific – Rangitikei					
Zone lwi Ngā Wairiki Ngāti Apa Te iwi Mōrehu Ngāti Hauiti Ngāti Hinemanu Ngāti Rangituhia	Public consultation	Consult while amending plan	Consult during decision making	Consult during decision making	Consult during decision making
Ernslaw One Ltd	Public consultation	Consult while amending plan	Consult during decision making	Consult during decision making	Consult during decision making
Forest 360	Public consultation	Consult while amending plan	Consult during decision making	Consult during decision making	Consult during decision making
John Turkington Forestry Ltd	Public consultation	Consult while amending plan	Consult during decision making	Consult during decision making	Consult during decision making
PF Olsen	Public consultation	Consult while amending plan	Consult during decision making	Consult during decision making	Consult during decision making
NZ Farm Forestry Association	Public consultation	Consult while amending plan	Consult during decision making	Consult during decision making	Consult during decision making
Rangitīkei District Council	Public consultation	Consult while amending plan	Consult during decision making	Consult during decision making	Consult during decision making
Zone-specific – Manawatū and Palmerston North					
Zone lwi Rangitāne ki Manawatū Ngāti Hineaute Ngāti Kauwhata Ngāti Tūwharetoa	Public consultation	Consult while amending plan	Consult during decision making	Consult during decision making	Consult during decision making

Stakeholder	Fire plan development	Fire plan amendment	Changing fire season to prohibited	Section 52 fire prohibitions	Section 52 restrictions/ prohibitions on activities
Ngāti Raukawa					
NZ Defence Force (Ōhakea, Linton)	Public consultation	Consult while amending plan	Consult during decision making	Consult during decision making	Consult during decision making
Ernslaw One Ltd	Public consultation	Consult while amending plan	Consult during decision making	Consult during decision making	Consult during decision making
NZ Carbon Farming	Public consultation	Consult while amending plan	Consult during decision making	Consult during decision making	Consult during decision making
Forest 360	Public consultation	Consult while amending plan	Consult during decision making	Consult during decision making	Consult during decision making
John Turkington Forestry Ltd	Public consultation	Consult while amending plan	Consult during decision making	Consult during decision making	Consult during decision making
Manawatū District Council	Public consultation	Consult while amending plan	Consult during decision making	Consult during decision making	Consult during decision making
Palmerston North City Council	Public consultation	Consult while amending plan	Consult during decision making	Consult during decision making	Consult during decision making
Zone-specific – Horowhenua					
Zone lwi Muaŭpoko Ngāti Raukawa Ngāti Tukorehe Ngāti Wehiwehi	Public consultation	Consult while amending plan	Consult during decision making	Consult during decision making	Consult during decision making
NZ Defence Force (Ōhakea, Linton)	Public consultation	Consult while amending plan	Consult during decision making	Consult during decision making	Consult during decision making
Ernslaw One Ltd	Public consultation	Consult while amending plan	Consult during decision making	Consult during decision making	Consult during decision making

Stakeholder	Fire plan development	Fire plan amendment	Changing fire season to prohibited	Section 52 fire prohibitions	Section 52 restrictions/ prohibitions on activities
John Turkington Forestry	Public consultation	Consult while amending plan	Consult during decision making	Consult during decision making	Consult during decision making
Forest 360	Public consultation	Consult while amending plan	Consult during decision making	Consult during decision making	Consult during decision making
NZ Carbon farming	Public consultation	Consult while amending plan	Consult during decision making	Consult during decision making	Consult during decision making
Horowhenua District Council	Public consultation	Consult while amending plan	Consult during decision making	Consult during decision making	Consult during decision making
Zone-specific – Manawatū/Whanganui Coastal					
Ernslaw One Ltd	Public consultation	Consult while amending plan	Consult during decision making	Consult during decision making	Consult during decision making
John Turkington Forestry Ltd	Public consultation	Consult while amending plan	Consult during decision making	Consult during decision making	Consult during decision making
Forest 360	Public consultation	Consult while amending plan	Consult during decision making	Consult during decision making	Consult during decision making
PF Olsen Ltd	Public consultation	Consult while amending plan	Consult during decision making	Consult during decision making	Consult during decision making
Whanganui District Council	Public consultation	Consult while amending plan	Consult during decision making	Consult during decision making	Consult during decision making
Rangitīkei District Council	Public consultation	Consult while amending plan	Consult during decision making	Consult during decision making	Consult during decision making
Manawatū District Council	Public consultation	Consult while amending plan	Consult during decision making	Consult during decision making	Consult during decision making
Horowhenua District Council	Public consultation	Consult while amending plan	Consult during decision making	Consult during decision making	Consult during decision making
Horizons Regional Council	Public consultation	Consult while amending plan	Consult during decision making	Consult during decision making	Consult during decision making

If your organisation should be involved in fire plans and has an interest across the whole fire plan area or in a specific zone, please contact us about being added to this list.



Zone information

Ruapehu

Geography

The Ruapehu District encompasses the Ruapehu District Council boundary covering an area of 6,730 km²

Taumarunui sits in the north of the district at the confluence of the Whanganui and Ōngarue Rivers. It is Ruapehu's largest township.

The Whanganui River, at 290km, is the second-longest river and has the second-largest catchment in the North Island, draining most of the inland region west of Lake Taupō.

There are few roads in this area, which contains some of the largest surviving areas of native bush in the North Island.

In the centre of the district is National Park Village, which is adjacent to the World Heritage Tongariro National Park, encompassing the three iconic volcanoes of Mt Ruapehu, Ngāuruhoe and Tongariro. In the southern end of the Ruapehu zone sits Waiouru, Ohakune, Raetihi and Pipiriki.

Demographics

Ruapehu is one of New Zealand's largest districts by land area, but with one of the smallest permanent population counts, made up of many small, diverse, and geographically spread-out rural communities, leaving large areas of uninhabited land

Ruapehu has an estimated population of 13,000 (June 2022) but this increases dramatically with visitor numbers. There are a higher number of tourists and non-permanent populations throughout the year, in particular the summer and winter seasons, due to recreational activity.

Climate/weather

In the summer the region is warm, with a maximum mid-summer daily average of between 20.1 and 22.9°C. Sunshine hours, at 1,800-2,000 hours per annum, approximate the national average for much of the region.

In the winter the minimum mid-winter daily average for coastal areas is 4.0 to 7.9°C, while inland areas are considerably colder. Waiouru has a minimum midwinter daily average of 0.1°C and Chateau Tongariro experienced the lowest temperature recorded in the North Island, falling to -13.6°C on 7 July 1937. This results in frost curing.

Because of the surrounding mountains and volcanoes this draws a substantial amount of rainfall up to 2200mm annually. The average annual temperature is 11.6°C in Ruapehu. The average annual rainfall is 1792 mm.

Land cover/ land use

Ruapehu has well developed primary production, forestry, carbon forestry, manufacturing, and visitor industries. The district is landlocked and contains the western half of the Tongariro National Park, including most of Mount Ruapehu and the western sides of Mount Ngāuruhoe and Mount Tongariro, as well as part of the Whanganui National Park and Pureroa Forest Park.

Industry

Industry	Contributes to increased risk of fire in high risk conditions	Affected by use of fire control measures	Needs to be protected by using fire control measures
Primary production, including horticulture and agriculture use of machinery – sparks use of fire for land management relevant operations affected			
 Forestry use of machinery – sparks relevant operations affected Use of firebreaks 			
Holiday destination with recreational activities	\boxtimes	\boxtimes	
Apiculture (beekeeping)Use of smokeUse of fire to destroy infested hives			

Lifeline utilities/other infrastructure

Lifeline utility/ other infrastructure	Contributes to increased risk of fire in high risk conditions	Affected by use of fire control measures	Needs to be protected by using fire control measures
Electricity transmission lines	\boxtimes	\boxtimes	
Sparking during high winds			
 Use of auto-reclosers limited in high fire danger Recommended vegetation mitigation practices 			
 Natural gas distribution network Gas leaks Protected by own controls on use of fire and other activities in vicinity 			
Roading network Sparks from vehicle malfunction, discarded cigarettes Spark causing activities during road maintenance and mowing			
Railway line Sparks from passing trains and maintenance equipment	×		

Recreational locations

Historically there have been no closures of recreational locations in this zone. Recreational activities including mountain biking, tramping, large public events, walkways, and parks will be assessed as part of the risk profiling for setting controls.

Cultural and recreational activities and events

Tangata whenua have very strong ties to their whenua (land) and culture, and value being able to use their whenua without unnecessary restrictions.

We will consult with tangata whenua and consider the needs of iwi when making decisions about implementing restrictions or prohibitions with our fire control powers. The relevant iwi for this zone are listed as stakeholders.

Large scale events that might be cancelled because a restriction on activities can have a significant economic impact.

Placing restrictions or prohibitions on fire hazardous activities should not impose any unreasonable restrictions on people living and enjoying recreational activities in this zone.

Cultural and recreational activities and events	Contributes to increased risk of fire in high risk conditions	Affected by use of fire control measures	Needs to be protected by using fire control measures
Cultural cooking, e.g. Hāngī			
FireworksUse may be prohibited during high fire danger			
Concerts with pyrotechnicsManaged with other approvals	\boxtimes	\boxtimes	
Back country and recreational activities Campfires Hunting Use of off-road vehicles			

Special risk areas

Special risk area	Contributes to increased risk of fire in high risk conditions	Affected by use of fire control measures	Needs to be protected by using fire control measures
Tongariro National Park			
Whanganui National Park.			
Raurimu Spiral			\boxtimes
Whakapapa Village			

Known fire hazards There are no known fire hazard removal cases in this zone.

Frequency of elevated fire danger

On average, this zone experiences:

- 3 days of extreme fire danger per fire season (Oct-May)
- 10 days of very high fire danger per fire season (Oct- May)

Fire history

The known fire history for this zone for wildfires or fires caused by activities regulated by our fire control powers includes:

Year	Fire	Cause
2022	42 nd Traverse, Tongariro National Park	Unknown
2020	Pirihaka River fire, Pirihaka	Human activities

Predominant fuel type

The predominant fuel type in this zone is forest, scrub, grassland.

Thresholds

Fire seasons

Build-up Index (BUI) and the degree of grass curing (GC%) are the most relevant fire weather indices to monitor where there is a mixture of forestry and grasslands as the predominant fuel types.

Our District Trigger Thresholds are adapted from the Fire and Emergency New Zealand National Trigger Thresholds to suit local fire danger conditions in consultation with partners and sense checking of historical climatology data sets.

Use local table.

Grass Curing (GC%)	Build-up Index (BUI)		
(%)	0-40	40-60	>60
0-50	Open	Open	Restricted/Prohibited
50-70	Open/Restricted	Restricted	Prohibited
>70	Restricted	Prohibited	Prohibited

Interpreting this matrix:

Open	Open fire season
Open/Restricted	Open fire season but we may move to a restricted season earlier if forecast conditions support this.
Restricted	Restricted fire season
Restricted/prohibited	Restricted Fire Season but we may move to a prohibited season earlier if forecast conditions support this or stay in a prohibited season longer if grasses remain dry and cured.
Prohibited	Prohibited fire season

Prohibition on fires in open air (section 52)

We can use the same Fire Weather System trigger thresholds for prohibiting fires in the open air under section 52 as we do for changing to a prohibited fire season but use section 52 when the fire risk conditions are not expected to last long enough to make changing to a prohibited fire season practical.

Other local thresholds have not been set.

Prohibitions or restrictions on activities (section 52)

Localised trigger thresholds for applying section 52 to activities have not yet been developed, however there are some local mitigations used to reduce the need to implement it

Forestry operations

Forestry companies operate under the Forest Owners Fire Risk Management Guidelines, which they will apply during times of increased fire risk.

Roadside mowing, mowing, ploughing, harrowing fields or hot works

Fire and Emergency have a Mowing and Hot works group which was established to provide advice on current and forecast fire weather conditions during elevated risk. This allows spark hazardous operators to implement mitigation measures or stop work when risk is high.

Representative remote automated weather stations

The Remote Automated Weather Stations (RAWS) used to determine whether we have reached the trigger thresholds are:

Pureroa Forest Kirikau
Taumaranui Rotoira
Ngamatapouri Whangaehu
National Park Kakatahi

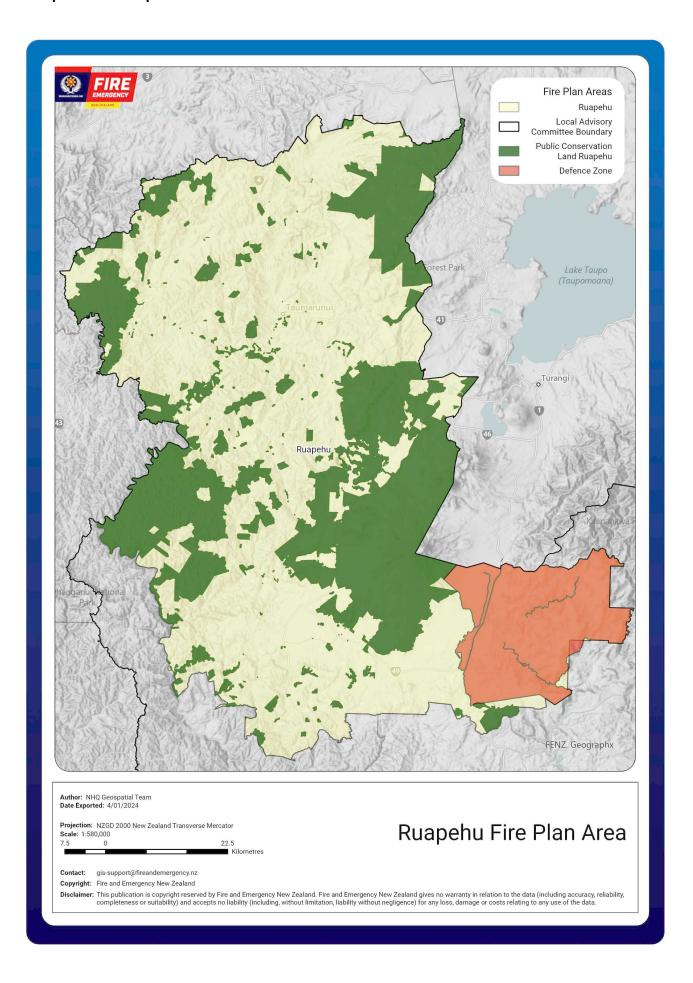
Ranana Waimarino Forest

Waiouru

The weather stations collectively provide data every hour. This data is assessed daily to help determine the fire season status.

Decisions surrounding change of fire season also consider upcoming weather predictions along with collected data from weather stations and local knowledge, which is determined by a trained professional.

Ruapehu zone map with defence zone



Whanganui

Geography

The Whanganui District has an area of 2,337 km² the majority of which is steep hill country with a narrow coastal strip of flat land and a major urban settlement on the lower banks of the Whanganui River. It contains the rugged Whanganui National Park (742.31 km²) consisting of lowland temperate rainforest.

For this Fire Plan, Whanganui City has been included in the Manawatū/Whanganui Coastal zone due to the City's coastal location comparative climate influences.

Demographics

The Whanganui zone comprises of Whanganui District Council area. The District has several isolated communities in the north with strong cultural ties to the Whanganui River and its history. Whanganui District has an estimated population of 42,600 (June 2022)

Climate/weather

The zone has a comparatively mild climate with greater climatic extremes inland. In summer the region is warm, with a maximum mid-summer daily average of between 20.1 and 22.9°C. In the winter the minimum mid-winter daily average for coastal areas is 4.0 to 7.9°C, while inland areas are considerably colder. The zone receives the New Zealand average in both sunshine hours of 1,800-2,000 hours per annum, and rainfall of 1,000-2,000 mm.

Land cover/ land use

Rural land use and land cover varies greatly across the district with a mix of pastoral, horticulture, forestry, and carbon forestry areas as well as large areas of native bush and regenerating scrub, often with high environmental and conservation values.

Industry

Industry	Contributes to increased risk of fire in high risk conditions	Affected by use of fire control measures	Needs to be protected by using fire control measures
Primary production, including horticulture and agriculture use of machinery – sparks use of fire for land management relevant operations affected			
 Forestry use of machinery – sparks relevant operations affected use of firebreaks 			
Holiday destination with recreational activities			

Industry	Contributes to increased risk of fire in high risk conditions	Affected by use of fire control measures	Needs to be protected by using fire control measures
Apiculture (beekeeping) Use of smoke Use of fire to destroy infested hives			

Lifeline utilities/other infrastructure

Lifeline utility/ other infrastructure	Contributes to increased risk of fire in high risk conditions	Affected by use of fire control measures	Needs to be protected by using fire control measures
 Electricity transmission lines Sparking during high winds Use of auto-reclosers limited in high fire danger Recommended vegetation mitigation practices 			
Railway lineSparks from passing trains and maintenance equipment			
 Roading network Sparks from vehicle malfunction, discarded cigarettes Spark causing activities during road maintenance and mowing 			
 Maui gas line Gas leaks Protected by own controls on use of fire and other activities in vicinity 			

Recreational locations

Historically there have been no closures of recreational locations in this zone. Recreational activities including mountain biking, tramping, large public events, walkways and parks will be assessed as part of the risk profiling for setting controls.

Cultural and recreational activities and events

Tangata whenua have very strong ties to their whenua (land) and culture, and value being able to use their whenua without unnecessary restrictions.

We will consult with tangata whenua and consider the needs of iwi when making decisions about implementing restrictions or prohibitions with our fire control powers. The relevant iwi for this zone are listed as stakeholders.

Large scale events that might be cancelled because a restriction on activities can have a significant economic impact.

Placing restrictions or prohibitions on fire hazardous activities should not impose any unreasonable restrictions on people living and enjoying recreational activities in this zone.

Cultural and recreational activities and events	Contributes to increased risk of fire in high risk conditions	Affected by use of fire control measures	Needs to be protected by using fire control measures
Cultural cooking, e.g. Hāngī		\boxtimes	
FireworksUse may be prohibited during high fire danger		\boxtimes	
Concerts with pyrotechnics • Managed with other approvals			
Back country and recreational activities Campfires Hunting Use of off-road vehicles			

Special risk areas

Special risk area	Contributes to increased risk of fire in high risk conditions	Affected by use of fire control measures	Needs to be protected by using fire control measures
Whanganui National Park		\boxtimes	\boxtimes

Known fire hazards

There are no known fire hazard removal cases in this zone.

Frequency of elevated fire danger

On average, this zone experiences:

- 10 days of extreme fire danger per fire season (Oct-May)
- 20 days of very high fire danger per fire season (Oct- May)

Fire history

The known fire history for this zone for wildfires or fires caused by activities regulated by our fire control powers includes:

Year	Fire	Cause
2020	Whanganui River Road	Human activities
2017	Ranana, Whanganui River	Unknown
2017	Lismore Forest, Whanganui	Human Activities
2014	Marangai Road, Whanganui	Human Activities

Predominant fuel type

The predominant fuel type in this zone is forest, scrub and grassland.

Thresholds

Fire seasons

Build-up Index (BUI) and the degree of grass curing (GC%) are the most relevant fire weather indices to monitor where there is a mixture of forestry and grasslands as the predominant fuel types.

Our District Trigger Thresholds are adapted from the Fire and Emergency New Zealand National Trigger Thresholds to suit local fire danger conditions in consultation with partners and sense checking of historical climatology data sets.

Use local table

Grass Curing (GC%)	Build-up Index (BUI)		
(%)	0-40	40-60	>60
0-50	Open	Open	Restricted/Prohibited
50-70	Open/Restricted	Restricted	Prohibited
>70	Restricted	Prohibited	Prohibited

Interpreting this matrix:

Open	Open fire season
Open/Restricted	Open fire season but we may move to a restricted season earlier if forecast conditions support this.
Restricted	Restricted fire season
Restricted/prohibited	Restricted Fire Season but we may move to a prohibited season earlier if forecast conditions support this or stay in a prohibited season longer if grasses remain dry and cured.
Prohibited	Prohibited fire season

Prohibition on fires in open air (section 52)

We can use the same Fire Weather System trigger thresholds for prohibiting fires in the open air under section 52 as we do for changing to a prohibited fire season but use section 52 when the fire risk conditions are not expected to last long enough to make changing to a prohibited fire season practical.

Other local thresholds have not been set.

Prohibitions or restrictions on activities (section 52)

Localised trigger thresholds for applying section 52 to activities have not yet been developed, however there are some local mitigations used to reduce the need to implement it.

Forestry operations

Forestry companies operate under the Forest Owners Fire Risk Management Guidelines, which they will apply during times of increased fire risk.

Roadside mowing, mowing, ploughing, harrowing fields or hot works

Fire and Emergency have a Mowing and Hot works group which was established to provide advice on current and forecast fire weather conditions during elevated risk. This allows spark hazardous operators to implement mitigation measures or stop work when risk is high.

Representative remote automated weather stations

The Remote Automated Weather Station (RAWS) used to determine whether we have reached the trigger thresholds are:

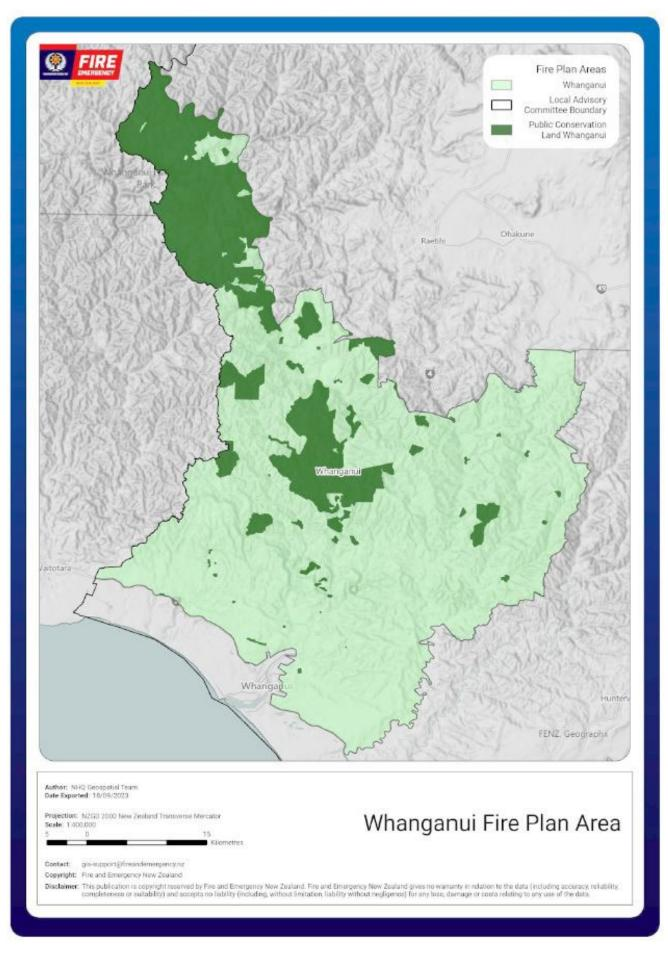
Ngamatapouri Ranana Ohakea

Waverly Whanganui Kakatahi Kauangaroa

The weather stations collectively provide data, hourly. Assessed daily, this data is used to help determine the fire season status.

Decisions surrounding change of fire season also considers upcoming weather predictions along with collected data from weather stations and local knowledge, which is determined by a trained professional.

Whanganui zone map



Rangitikei

Geography

The Rangitikei District stretches from the South Taranaki Bight coast toward the North Island Volcanic Plateau and Central North Island High Country. The district has a land area of 4,483.9 km². The district experiences changes in geography from coastal sand country in the south, pastoral hill country and forestry mid district and North Island high country to the northeast. The northern district boarders the Ruahine, Kaimanawa and Kaweka Forest Parks.

Demographics

The Rangitikei District comprises of townships; Taihape, Mangaweka, Ohingaiti, Hunterville, Marton, Bulls, Koitiata, Turakina and Whangaehu with Marton being the largest town in the district.

Rangitikei has an estimated population of 16,100 (June 2022).

Climate/weather

The zone has a comparatively mild climate with greater climatic extremes inland. In summer the region is warm, with a maximum mid-summer daily average of between 20.1 and 22.9°C. In the winter the minimum mid-winter daily average for coastal areas is 4.0 to 7.9°C, while inland areas are considerably colder. The zone receives the New Zealand average in both sunshine hours of 1,800-2,000 hours per annum, and rainfall of 1,000-2,000 mm.

Land cover/ land use

Rural land use and land cover varies greatly across the district with a mix of pastoral, forestry, carbon forestry areas as well as areas of native bush and regenerating scrub, often with high environmental and conservation values.

Industry

Industry	Contributes to increased risk of fire in high risk conditions	Affected by use of fire control measures	Needs to be protected by using fire control measures
Primary production, including horticulture and agriculture	\boxtimes		
• use of machinery – sparks			
 use of fire for land management 			
relevant operations affected			
 Forestry use of machinery – sparks relevant operations affected Use of firebreaks 			
Holiday destination with recreational activities			
Industry	Contributes to increased risk of fire in high risk conditions	Affected by use of fire control measures	Needs to be protected by using fire control measures

Apiculture (beekeeping)	\boxtimes	\boxtimes	
Use of smoke			
Use of fire to destroy infested hives			

Lifeline utilities/other infrastructure

Lifeline utility/other infrastructure	Contributes to increased risk of fire in high risk conditions	Affected by use of fire control measures	Needs to be protected by using fire control measures
 Electricity transmission lines Sparking during high winds Use of auto-reclosers limited in high fire danger Recommended vegetation mitigation practices 			
Railway line Sparks from passing trains and maintenance equipment			
Roading network Sparks from vehicle malfunction, discarded cigarettes Spark causing activities during road maintenance and mowing			
 Maui gas line Gas leaks Protected by own controls on use of fire and other activities in vicinity 			

Recreational locations

Historically there have been no closures of recreational locations in this zone. Recreational activities including mountain biking, tramping, large public events, walkways and parks will be assessed as part of the risk profiling for setting controls.

Cultural and recreational activities and events

Tangata whenua have very strong ties to their whenua (land) and culture, and value being able to use their whenua without unnecessary restrictions.

We will consult with tangata whenua and consider the needs of iwi when making decisions about implementing restrictions or prohibitions with our fire control powers. The relevant iwi for this zone are listed as stakeholders.

Large scale events that might be cancelled because a restriction on activities can have a significant economic impact.

Placing restrictions or prohibitions on fire hazardous activities should not impose any unreasonable restrictions on people living and enjoying recreational activities in this zone.

Cultural and recreational activities and events	Contributes to increased risk of fire in high risk conditions	Affected by use of fire control measures	Needs to be protected by using fire control measures
Cultural cooking, e.g. Hāngī			
FireworksUse may be prohibited during high fire danger			
Concerts with pyrotechnics Managed with other approvals	×		
Back country and recreational activities Campfires Hunting Use of off-road vehicles			

Special risk areas

Special risk area	Contributes to increased risk of fire in high risk conditions	Affected by use of fire control measures	Needs to be protected by using fire control measures
Northern Rangitikei High Country			

Known fire hazards

There are no known fire hazard removal cases in this zone.

Frequency of elevated fire danger

On average, this zone experiences:

- 10 days of extreme fire danger per fire season (Oct-May)
- 20 days of very high fire danger per fire season (Oct- May)

Fire history

The known fire history for this zone for wildfires or fires caused by activities regulated by our fire control powers includes:

Year	Fire	Cause
2022	Misty Hills Forest, Hunterville	Forestry operations
1983	Ohinewairua	land management operations

Predominant fuel type

The predominant fuel type in this zone is forest and grassland.

Thresholds

Fire seasons

Build-up Index (BUI) and the degree of grass curing (GC%) are the most relevant fire weather indices to monitor where there is a mixture of forestry and grasslands as the predominant fuel types.

Our District Trigger Thresholds are adapted from the Fire and Emergency New Zealand National Trigger Thresholds to suit local fire danger conditions in consultation with partners and sense checking of historical climatology data sets.

Use local table

Grass Curing (GC%)	Build-up Index (BUI)		
(%)	0-40	40-60	>60
0-50	Open	Open	Restricted/Prohibited
50-70	Open/Restricted	Restricted	Prohibited
>70	Restricted	Prohibited	Prohibited

Interpreting this matrix:

Open	Open fire season
Open/Restricted	Open fire season but we may move to a restricted season earlier if forecast conditions support this.
Restricted	Restricted fire season
Restricted/prohibited	Restricted Fire Season but we may move to a prohibited season earlier if forecast conditions support this or stay in a prohibited season longer if grasses remain dry and cured.
Prohibited	Prohibited fire season

Prohibition on fires in open air (section 52)

We can use the same Fire Weather System trigger thresholds for prohibiting fires in the open air under section 52 as we do for changing to a prohibited fire season but use section 52 when the fire risk conditions are not expected to last long enough to make changing to a prohibited fire season practical.

Other local thresholds have not been set.

Prohibitions or restrictions on activities (section 52)

Localised trigger thresholds for applying section 52 to activities have not yet been developed, however there are some local mitigations used to reduce the need to implement it.

Forestry operations

Forestry companies operate under the Forest Owners Fire Risk Management Guidelines, which they will apply during times of increased fire risk.

Roadside mowing, mowing, ploughing, harrowing fields or hot works

Fire and Emergency have a Mowing and Hot works group which was established to provide advice on current and forecast fire weather conditions during elevated risk. This allows spark hazardous operators to implement mitigation measures or stop work when risk is high.

Representative remote automated weather stations

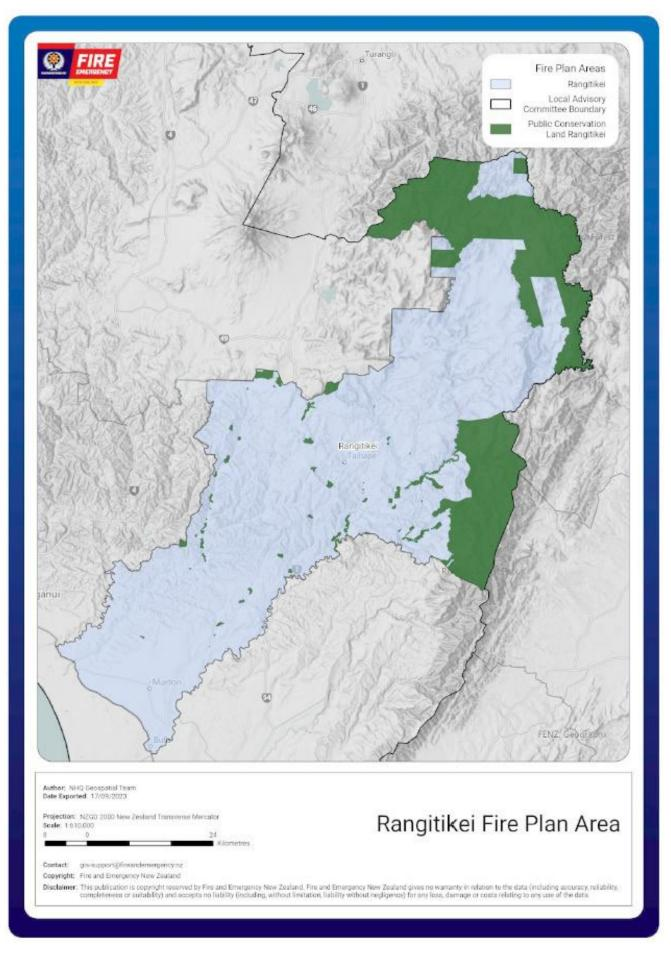
The Remote Automated Weather Station (RAWS) used to determine whether we have reached the trigger thresholds are:

Kauangaroa Kakatahi Santoft Hunterville Ohakea Tarn Track Ngamatea Three Kings Ruahine

The weather stations collectively provide data, hourly. Assessed daily, this data is used to help determine the fire season status.

Decisions surrounding change of fire season also considers upcoming weather predictions along with collected data from weather stations and local knowledge, which is determined by a trained professional.

Rangitikei zone map



Manawatū and Palmerston North

Geography

Manawatū District includes most of the area between the Manawatū River in the south and the Rangitīkei River in the north, stretching from slightly south of the settlement of Himatangi in the south, to east of Mangaweka in the north, following the Kawhatau River to the top of the Ruahine Range. Its main town is Feilding.

The district covers a land area of 2,567 km².

Palmerston North's official limits of the city take in rural areas to the south, northeast, north-west and west of the main urban area, extending to the Tararua Ranges and southern Ruahine Range; including the town of Ashhurst at the mouth of the Manawatū Gorge, the villages of Bunnythorpe and Longburn in the north and south respectively. The city covers a land area of 395 km² and is the largest city within the Manawatū-Whanganui District.

It has a combined land area of 2,962 km².

Demographics

Manawatū District has an estimated population of 33,900 (June2022).

Palmerston North City has an estimated population of 90,400 (June 2022).

Climate/weather

The Manawatū District and Palmerston North City have relatively few climatic extremes. The rainfall is usually adequate for pasture growth, except on occasions in the summer, and temperatures have a relatively small range.

Summers are warm and frosts are frequent in sheltered inland areas during winter. The weather is often cloudy about the hills, but sunshine hours increase toward the west coast where around 2025 hours are recorded each year. Except at higher elevations, snow and hail are rare occurrences, although fog occurs at times in coastal areas.

The wind usually comes from the west and day to day weather conditions are mild except during the occasional depression or when a tropical storm passes to the east of the North Island.

Land cover/ land use

Rural land use and land cover varies greatly across the District with a mix of pastoral, horticulture, forestry areas as well as the areas of native bush and regenerating scrub, often with high environmental and conservation values. Rural urban interfaces with small urban styled subdivisions, lifestyle blocks, small rural communities/villages create several challenges when mitigating the threats and risks associated with fire.

Industry

Industry	Contributes to increased risk of fire in high risk conditions	Affected by use of fire control measures	Needs to be protected by using fire control measures
Primary production, including horticulture and agriculture			
• use of machinery – sparks			
 use of fire for land management 			
relevant operations affected			

Industry	Contributes to increased risk of fire in high risk conditions	Affected by use of fire control measures	Needs to be protected by using fire control measures
 Forestry use of machinery – sparks relevant operations affected Use of firebreaks 			
Apiculture (beekeeping) Use of smoke Use of fire to destroy infested hives			

Lifeline utilities/other infrastructure

Lifeline utility/ other infrastructure	Contributes to increased risk of fire in high risk conditions	Affected by use of fire control measures	Needs to be protected by using fire control measures
Wind farms			
Bunnythorpe substation			
Turitea Reserve		\boxtimes	\boxtimes
 Electricity transmission lines Sparking during high winds Use of auto-reclosers limited in high fire danger Recommended vegetation mitigation practices 			
Railway line Sparks from passing trains and maintenance equipment			
 Roading network Sparks from vehicle malfunction, discarded cigarettes Spark causing activities during road maintenance and mowing 			
 Natural gas distribution network Gas leaks Protected by own controls on use of fire and other activities in vicinity 			

Recreational locations

Historically there have been no closures of recreational locations in this zone. Recreational activities including mountain biking, tramping, large public events, walkways and parks will be assessed as part of the risk profiling for setting controls.

Cultural and recreational activities and events

Tangata whenua have very strong ties to their whenua (land) and culture, and value being able to use their whenua without unnecessary restrictions.

We will consult with tangata whenua and consider the needs of iwi when making decisions about implementing restrictions or prohibitions with our fire control powers.

Large scale events that might be cancelled because a restriction on activities can have a significant economic impact.

Placing restrictions or prohibitions on fire hazardous activities should not impose any unreasonable restrictions on people living and enjoying recreational activities in this zone.

Cultural and recreational activities and events	Contributes to increased risk of fire in high risk conditions	Affected by use of fire control measures	Needs to be protected by using fire control measures
Cultural cooking, e.g. Hāngī			
Fireworks	\boxtimes	\boxtimes	
Use may be prohibited during high fire danger			
Back country and recreational activities	\boxtimes	\boxtimes	
 Campfires 			
Hunting			
Use of off-road vehicles			

Special risk areas

Special risk area	Contributes to increased risk of fire in high risk conditions	Affected by use of fire control measures	Needs to be protected by using fire control measures
Turitea Reserve			

Known fire hazards

There are no known fire hazard removal cases in this zone.

Frequency of elevated fire danger

On average, this zone experiences:

- 10 days of extreme fire danger per fire season (Oct-May)
- 20 days of very high fire danger per fire season (Oct- May)

Fire history

The known fire history for this zone for wildfires or fires caused by activities regulated by our fire control powers includes:

Year	Fire	Cause
2022	Kendalls Line	Land management operations
2015	Kellow Road	Vehicle exhaust

Predominant fuel type

The predominant fuel type in this zone is forest and grassland.

Thresholds

Fire seasons

Build-up Index (BUI) and the degree of grass curing (GC%) are the most relevant fire weather indices to monitor where there is a mixture of forestry and grasslands as the predominant fuel types.

Our District Trigger Thresholds are adapted from the Fire and Emergency New Zealand National Trigger Thresholds to suit local fire danger conditions in consultation with partners and sense checking of historical climatology data sets.

Use local table

Grass Curing (GC%)	Build-up Index (BUI)		
(%)	0-40	40-60	>60
0-50	Open	Open	Restricted/Prohibited
50-70	Open/Restricted	Restricted	Prohibited
>70	Restricted	Prohibited	Prohibited

Interpreting this matrix:

1	Open	Open fire season
	Open/Restricted	Open fire season but we may move to a restricted season earlier if forecast conditions support this.
	Restricted	Restricted fire season
	Restricted/prohibited	Restricted Fire Season but we may move to a prohibited season earlier if forecast conditions support this or stay in a prohibited season longer if grasses remain dry and cured.
	Prohibited	Prohibited fire season

Prohibition on fires in open air (section 52)

We can use the same Fire Weather System trigger thresholds for prohibiting fires in the open air under section 52 as we do for changing to a prohibited fire season but use section 52 when the fire risk conditions are not expected to last long enough to make changing to a prohibited fire season practical.

Other local thresholds have not been set.

Prohibitions or restrictions on activities (section 52)

Localised trigger thresholds for applying section 52 to activities have not yet been developed, however there are some local mitigations used to reduce the need to implement it.

Forestry operations

Forestry companies operate under the Forest Owners Fire Risk Management Guidelines, which they will apply during times of increased fire risk.

Roadside mowing, mowing, ploughing, harrowing fields or hot works

Fire and Emergency have a Mowing and Hot works group which was established to provide advice on current and forecast fire weather conditions during elevated

risk. This allows spark hazardous operators to implement mitigation measures or stop work when risk is high.

Representative remote automated weather stations

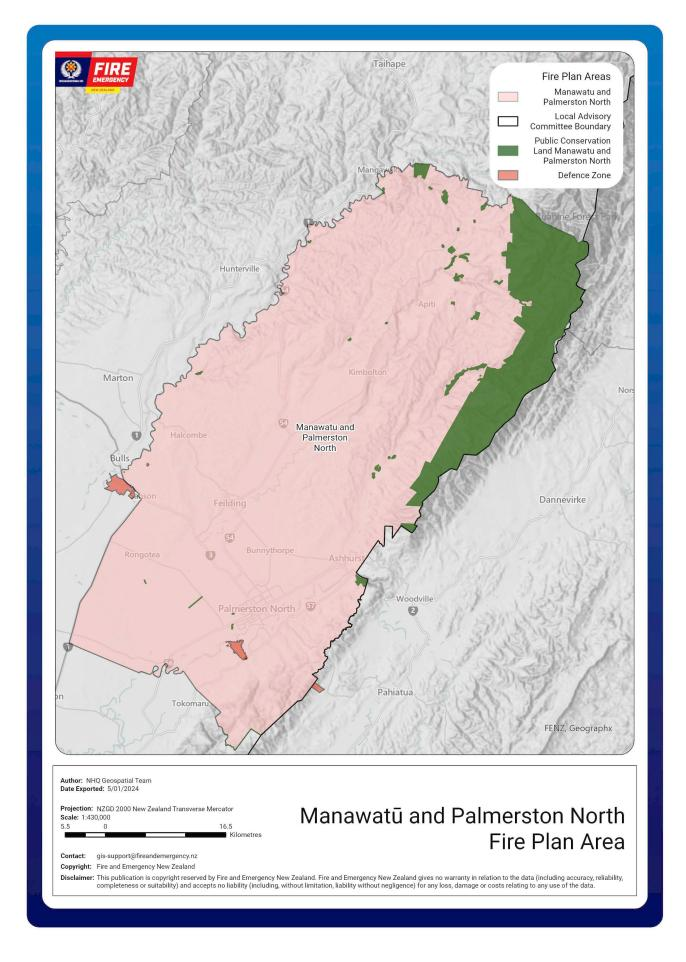
The Remote Automated Weather Stations (RAWS) used to determine whether we have reached the trigger thresholds are:

Ruahine Hunterville Feilding
Turitea Ohakea Santoft
Levin Palmerston North

The weather stations collectively provide data, hourly. Assessed daily, this data is used to help determine the fire season status.

Decisions surrounding change of fire season also considers upcoming weather predictions along with collected data from weather stations and local knowledge, which is determined by a trained professional.

Manawatū and Palmerston North zone map



Horowhenua

Geography

Horowhenua is located north of Wellington and Kāpiti. It stretches from slightly north of the town of \bar{O} taki in the south to just south of Himatangi in the north, and from the coast to the top of the Tararua Range in the east. Its main town is Levin. The district covers a land area of 1,064 km². Manawatū

Demographics

Horowhenua District has an estimated population of 37,000 (June 2022)

Climate/weather

The Horowhenua District has relatively few climatic extremes. The rainfall is usually adequate for pasture growth, except on occasions in the summer, and temperatures have a relatively small range.

Summers are warm and frosts are frequent during the winter in sheltered inland areas. Cloudy weather is common around the hills, but sunshine hours increase toward the west coast where approximately 2025 hours are recorded each year. Snow and hail are rare occurrences except at higher elevations. Coastal areas occasionally experience fog.

The wind usually comes from the west and day to day weather conditions are mild, except during the occasional depression or when a tropical storm passes to the east of the North Island.

Land cover/

Rural land use and land cover varies greatly across the district with a mix of pastoral, horticulture and forestry areas as well as areas of native bush and regenerating scrub, often with high environmental and conservation values.

Rural urban interfaces with small urban styled subdivisions, lifestyle blocks, small rural communities/villages create several challenges when mitigating the threats and risks associated with fire.

Lifeline utilities/other infrastructure

Lifeline utility/ other infrastructure	Contributes to increased risk of fire in high risk conditions	Affected by use of fire control measures	Needs to be protected by using fire control measures
Electricity transmission lines	\boxtimes	\boxtimes	
Sparking during high winds			
 Use of auto-reclosers limited in high fire danger 			
 Recommended vegetation mitigation practices 			
Railway line	\boxtimes	\boxtimes	
Sparks from passing trains and maintenance equipment			
Roading network	\boxtimes	\boxtimes	
 Sparks from vehicle malfunction, discarded cigarettes 			
Spark causing activities during road maintenance and mowing			
Natural gas distribution network			

Gas leaks		
Protected by own controls on use of fire and other activities in vicinity		

Recreational locations

Historically there have been no closures of recreational locations in this zone. Recreational activities including mountain biking, tramping, large public events, walkways and parks will be assessed as part of the risk profiling for setting controls.

Cultural and recreational activities and events

Tangata whenua have very strong ties to their whenua (land) and culture, and value being able to use their whenua without unnecessary restrictions.

We will consult with tangata whenua and consider the needs of iwi when making decisions about implementing restrictions or prohibitions with our fire control powers.

Large scale events that might be cancelled because a restriction on activities can have a significant economic impact.

Placing restrictions or prohibitions on fire hazardous activities should not impose any unreasonable restrictions on people living and enjoying recreational activities in this zone.

Cultural and recreational activities and events	Contributes to increased risk of fire in high risk conditions	Affected by use of fire control measures	Needs to be protected by using fire control measures
Cultural cooking, e.g. Hāngī			
FireworksUse may be prohibited during high fire danger			
Back country and recreational activities Campfires Hunting Use of off-road vehicles			

Special risk areas

There are no special risk areas in this zone.

Known fire hazards

There are no known fire hazard removal cases in this zone.

Frequency of elevated fire danger

On average, this zone experiences:

- 10 days of extreme fire danger per fire season (Oct-May)
- 20 days of very high fire danger per fire season (Oct- May)

Fire history

The known fire history for this zone for wildfires or fires caused by activities regulated by our fire control powers includes:

Year	Fire	Cause
2022	Tokomaru Valley Road	Land management operations

type

Predominant fuel The predominant fuel type in this zone is forest and grassland.

Thresholds

Fire seasons

Build-up Index (BUI) and the degree of grass curing (GC%) are the most relevant fire weather indices to monitor where there is a mixture of forestry and grasslands as the predominant fuel types.

Our District Trigger Thresholds are adapted from the Fire and Emergency New Zealand National Trigger Thresholds to suit local fire danger conditions in consultation with partners and sense checking of historical climatology data sets.

Local table

Grass Curing (GC%)	Build-up Index (BUI)		
(%)	0-40	40-60	>60
0-50	Open	Open	Restricted/Prohibited
50-70	Open/Restricted	Restricted	Prohibited
>70	Restricted	Prohibited	Prohibited

Interpreting this matrix:

Open	Open fire season
Open/Restricted	Open fire season but we may move to a restricted season earlier if forecast conditions support this.
Restricted	Restricted fire season
Restricted/prohibited	Restricted Fire Season but we may move to a prohibited season earlier if forecast conditions support this or stay in a prohibited season longer if grasses remain dry and cured.
Prohibited	Prohibited fire season

Prohibition on fires in open air (section 52)

We can use the same Fire Weather System trigger thresholds for prohibiting fires in the open air under section 52 as we do for changing to a prohibited fire season but use section 52 when the fire risk conditions are not expected to last long enough to make changing to a prohibited fire season practical.

Other local thresholds have not been set.

Prohibitions or restrictions on activities (section 52)

Localised trigger thresholds for applying section 52 to activities have not yet been developed, however there are some local mitigations used to reduce the need to implement it

Forestry operations

Forestry companies operate under the Forest Owners Fire Risk Management Guidelines, which they will apply during times of increased fire risk.

Roadside mowing, mowing, ploughing, harrowing fields or hot works

Fire and Emergency have a Mowing and Hot works group which was established to provide advice on current and forecast fire weather conditions during elevated risk. This allows spark hazardous operators to implement mitigation measures or stop work when risk is high.

Representative remote automated weather stations

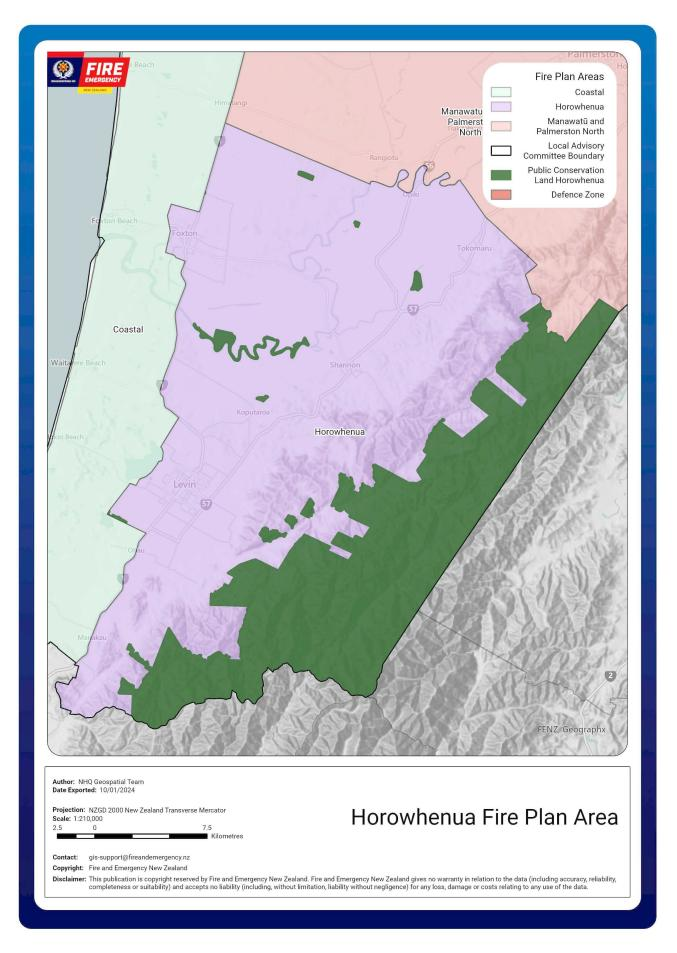
The Remote Automated Weather Stations (RAWS) used to determine whether we have reached the trigger thresholds are:

Levin Porirua Santoft
Turitea Te Horo Ohakea

The weather stations collectively provide data, hourly. Assessed daily, this data is used to help determine the fire season status.

Decisions surrounding change of fire season also considers upcoming weather predictions along with collected data from weather stations and local knowledge, which is determined by a trained professional.

Horowhenua zone map



Manawatū/Whanganui Coastal

Geography

Starting at Waikawa Beach in the southern coastal Horowhenua to State Highway 1. Following State Highway 1 north to Sanson in the Manawatū District where it then turns into State Highway 3 Northeast through to Nukumaru west of Whanganui.

Whanganui City is included in this zone due to the city's coastal location comparative climate influences. More information on the Whanganui District can be found in the Whanganui Zone.

Demographics

This zone is made up of permanent population, commuters and retirement populations. During seasonal summer, populations increase. It is a high growth area with many subdivisions mainly along the Horowhenua coast.

The Manawatū/Whanganui coastal zone is comprised of the following communities:

- Mowhanau Beach
- Koitiata
- Tangimoana
- Himatangi Beach
- Foxton Beach
- Waitārere Beach
- Turakina

- Hōkio Beach
- Waikawa Beach
- Manakau
- Ōhau
- Moana Roa Beach/Scotts Ferry
- Whanganui City

Climate/weather

The zone has a mild climate. In summer, the region is warm, with a maximum midsummer daily average of between 20 and 28°C. In the winter, the minimum midwinter daily average for coastal areas is 6.0 to 8.0°C.

Average rainfall of 1600mm per annum. The prevailing air flow is from the westerly quarter.

Land cover/ land use

This zone is primarily made up of mainly flat to rolling sand country featuring coastal grasses, scrub, and production forestry, with dairy farming and forestry being the main land use. Additionally, there are nine small townships mainly located on the coast with easily accessible beaches resulting in high recreational activity and the seasonal population growth, which significantly increases the fire risk. These conditions pose several challenges when mitigating the threats and risks associated with fire.

Lifeline utilities/other infrastructure

Lifeline utility/ other infrastructure	Contributes to increased risk of fire in high risk conditions	Affected by use of fire control measures	Needs to be protected by using fire control measures
 Electricity transmission lines Sparking during high winds Use of auto-reclosers limited in high fire danger Recommended vegetation mitigation practices 			

 Roading network Sparks from vehicle malfunction, discarded cigarettes Spark causing activities during road maintenance and mowing 		
 Natural gas distribution network Gas leaks Protected by own controls on use of fire and other activities in vicinity 		

Recreational locations

Historically there have been no closures of recreational locations in this zone. Recreational activities including mountain biking, tramping, large public events, walkways and parks will be assessed as part of the risk profiling for setting controls.

Cultural and recreational activities and events

Tangata whenua have very strong ties to their whenua (land) and culture, and value being able to use their whenua without unnecessary restrictions.

We will consult with tangata whenua and consider the needs of iwi when making decisions about implementing restrictions or prohibitions with our fire control powers.

Large scale events that might be cancelled because a restriction on activities can have a significant economic impact.

Placing restrictions or prohibitions on fire hazardous activities should not impose any unreasonable restrictions on people living and enjoying recreational activities in this zone.

Cultural and recreational activities and events	Contributes to increased risk of fire in high risk conditions	Affected by use of fire control measures	Needs to be protected by using fire control measures
Cultural cooking, e.g. Hāngī			
FireworksUse may be prohibited during high fire danger			
Recreational activities Beach/Campfires Fishing activities Hunting Use of off-road vehicles			

Special risk areas

There are no special risk areas in this zone.

Known fire hazards

There are no known long-term fire hazards listed for this zone in the Fire Hazard Removal Case Management System.

Frequency of elevated fire danger

On average, this zone experiences:

• 15 days of extreme fire danger per fire season (Oct-May)

• 25 days of very high fire danger per fire season (Oct- May)

Fire history

The known fire history for this zone for wildfires or fires caused by activities regulated by our fire control powers includes:

Year	Fire	Cause
2021	Lake Road, Himatangi	Human activities
2020	Santoft Forest, Raumai, Defence Force	Defence Force activities
2020	Brandon Hall Road, Bulls	Human activities
2016	Santoft Road, Bulls	Unpermitted burn

Predominant fuel type

The predominant fuel type in this zone is forest and grassland.

Thresholds

Fire seasons

Build-up Index (BUI) and the degree of grass curing (GC%) are the most relevant fire weather indices to monitor where there is a mixture of forestry and grasslands as the predominant fuel types.

Our District Trigger Thresholds are adapted from the Fire and Emergency New Zealand National Trigger Thresholds to suit local fire danger conditions in consultation with partners and sense checking of historical climatology data sets.

Local table

Grass Curing (GC%)	g g		
(%)	0-40	40-70	>70
0-50	Open	Open/Restricted	Restricted/Prohibited
50-70	Open/Restricted	Restricted	Prohibited
>70	Restricted/Prohibited	Prohibited	Prohibited

Interpreting this matrix:

Open	Open fire season
Open/Restricted	Open fire season but we may move to a restricted season earlier if forecast conditions support this.
Restricted	Restricted fire season
Restricted/prohibited	Restricted Fire Season but we may move to a prohibited season earlier if forecast conditions support this or stay in a prohibited season longer if grasses remain dry and cured.
Prohibited	Prohibited fire season

Prohibition on fires in open air (section 52)

We can use the same Fire Weather System trigger thresholds for prohibiting fires in the open air under section 52 as we do for changing to a prohibited fire season but use section 52 when the fire risk conditions are not expected to last long enough to make changing to a prohibited fire season practical.

Other local thresholds have not been set.

Prohibitions or restrictions on activities (section 52)

Localised trigger thresholds for applying section 52 to activities have not yet been developed, however there are some local mitigations used to reduce the need to implement it

Forestry operations

Forestry companies operate under the Forest Owners Fire Risk Management Guidelines, which they will apply during times of increased fire risk.

Roadside mowing, mowing, ploughing, harrowing fields or hot works

Fire and Emergency have a Mowing and Hot works group which was established to provide advice on current and forecast fire weather conditions during elevated risk. This allows spark hazardous operators to implement mitigation measures or stop work when risk is high.

Representative remote automated weather stations

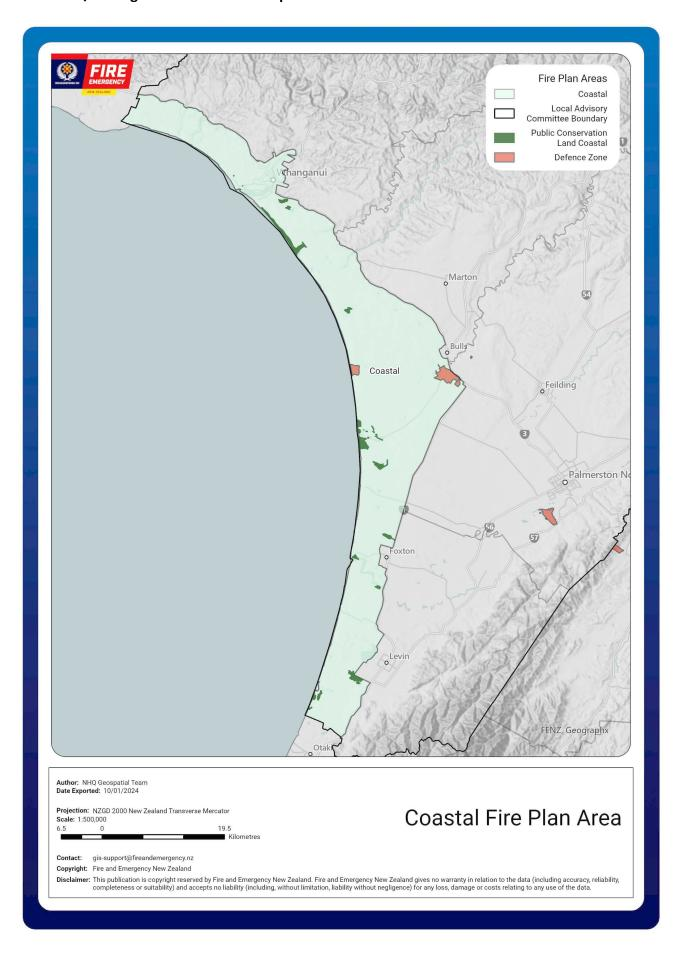
The Remote Automated Weather Stations (RAWS) used to determine whether we have reached the trigger thresholds are:

Whanganui Santoft Levin
Waverly Kauangaroa Ohakea
Te Horo Turitea

The weather stations collectively provide data, hourly. Assessed daily, this data is used to help determine the fire season status.

Decisions surrounding change of fire season also considers upcoming weather predictions along with collected data from weather stations and local knowledge, which is determined by a trained professional.

Manawatū/Whanganui Coastal zone map



Public conservation land

Geography

Geography of these areas differ across the Manawatū-Whanganui District. Areas of significance include Tongariro and Whanganui National parks, Ruahine and Tararua Forest parks. The northern Rangitikei high country boundary's the Kaweka and Kaimanawa Forest Parks. Across the district there are multiple smaller reserves and recreational areas.

Climate/weather

Climate across Public Conservation Land in the Manawatū-Whanganui District differs due to locality. A great portion of these areas are at higher altitudes resulting in cooler temperatures in winter months.

Chateau Tongariro located within the Tongariro National Park, experienced the lowest temperature recorded in the North Island, falling to -13.6°C on 7 July 1937. The central plateau and higher altitude areas often experience frost curing. Because of the surrounding mountains and volcanoes this draws a substantial amount of rainfall up to 2200mm annually. The average annual temperature is 11.6°C in Ruapehu. The average annual rainfall is 1792 mm.

Ruahine and Tararua Forest Parks are characterised by a cool, cloudy climate with heavy rain at times. These areas are renowned for strong winds especially in the southern ranges, and there can be snow at any time of the year.

Land cover

The land cover of these areas is grasslands, tussock, native scrub and native forest.

Special risk areas

Special risk area	Contributes to increased risk of fire in high risk conditions	Affected by use of fire control measures	Needs to be protected by using of fire control measures
Tongariro National Park			
Whanganui National Park			
Ruahine Forest park		\boxtimes	
Tararua Forest Park		\boxtimes	

Known fire hazards There are no known long-term fire hazards for this zone

Fire history

The known fire history in public conservation lands zone includes:

Year	Fire	Cause
2022	42 nd Traverse Tongariro National Park	Unknown
2013	Ranana Whanganui River	Unknown

Thresholds

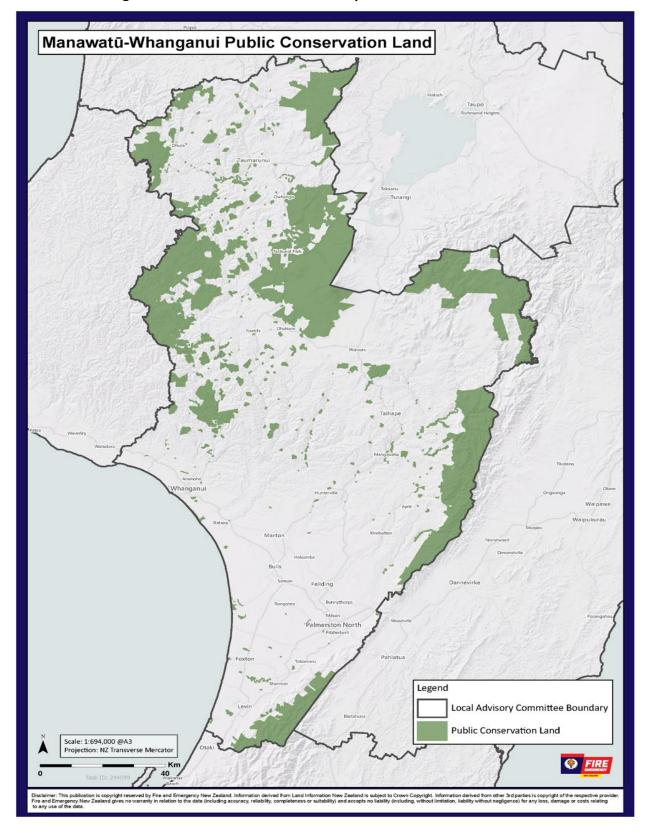
Restricted seasons year-round

Due to the values at risk, public conservation lands are kept in a restricted fire season when they are not in a prohibited fire season. Even when the surrounding zone goes to an open fire season, public conservation land will remain in a restricted fire season.

Thresholds for declaring or revoking a prohibited fire season are the same as the thresholds for the surrounding zone.



Manawatū-Whanganui Public Conservation Land map



Defence Zone (Waiouru, Ōhakea, Linton, Raumai Training Area)

Geography

There are several Defence Areas within the Manawatū-Whanganui local area.

- Ohakea Airbase
- Raumai Air Weapons Range
- Waiouru Military Training Area
- Linton Military Camp/Makomako

Special risk areas

Activities carried out by the Defence Force may potentially have an impact on the surrounding zones.

Fire history

The known fire history in the Defence Force zone includes:

Year	Fire	Cause
2020	Raumai weapons range	Defence Force activities

Thresholds

Fire seasons

Activities within these listed Defence Areas are subject to New Zealand Defence Force fire control powers, including fire permit requirements:

Any New Zealand Defence Force activities, including training activities, in other Defence Areas in the Manawatū-Whanganui local area are subject to Fire and Emergency's fire permit requirements, though not our other fire control powers.

Further information about the boundaries of the defence areas and applicable fire controls is available through https://www.nzdf.mil.nz/nzdf/contact-us/.

Refer to the Defence Force fire plans for triggers for fire seasons in the listed Defence Areas.

Defence Areas in locations not covered by a Defence Force fire plan follow the same triggers for fire seasons, etc. as the surrounding zone.

Defence zone map

